

ASX RELEASE

28 April 2022

COMPANY

ASX: SNG **ACN**: 619 211 826

CAPITAL STRUCTURE

Shares: 95,925,475 **Options:**14,293,262

BOARD

Brian Rodan Managing Director

Paul Angus
Technical Director

Keith Murray Non-Executive Director

Sebastian Andre Company Secretary

CONTACT

Level 2 41-43 Ord Street West Perth WA 6005 t: +61 6458 4200 e: admin@sirengold.com.au w: sirengold.com.au

PROJECTS



New 3km Gold Zone Discovered at Lyell

Siren Gold Limited (ASX: **SNG**) (**Siren** or the **Company**) is pleased to provide an update on exploration activities at its Lyell project.

Highlights

- New NW trending gold zone extends for over 3kms. The Alpine United,
 Break of Day and United Victory mines lie along this same 3km trend.
- A 50m long outcrop along this zone between the United Victory and Break
 of Day mines contains disseminated acicular arsenopyrite that looks
 very similar to the mineralisation found at Alexander River.
- Mapping indicates that the mineralisation maybe up to 10m thick.
- Rock chip samples along this outcrop ranged from 0.7 to 8.6g/t Au. A sample was also taken of small <5cm limonitic stained quartz veins in sandstone that assayed 6.2g/t Au.
- These results are very encouraging, along with **visible gold** found in quartz float at the **Break of Day** mine 1km to the south.
- The soil samples along the NW gold trend identify several anomalous areas and may represent mineralised shoots similar to Alexander River.

Historic Production

The **Lyell Goldfield** is located 40kms north of Reefton (Figure 1), where gold bearing quartz lodes were worked over a continuous strike length of 5km. The **Lyell Goldfield** is the northern extension of the **Reefton Goldfield** that produced 2 Moz of gold at an average recovered grade of 16g/t. The project overlays the areas of the historic **Alpine United** mine which produced ~80koz of gold at an average recovered grade of ~17g/t between 1874 and closing in 1912.

Māori prospectors were the first to recover gold from the Lyell region. Several large gold nuggets were found weighing between 17 and 52oz¹. Nuggets are still being discovered at Lyell, with two nuggets, weighing 1.3oz and 7oz, found in 2020².

Quartz mining commenced in the 1870's, with the **Alpine United** mine producing the first reef gold in 1871 and over a 42-year period 21 mines produced over 91koz of gold at an average recovered grade of **18.4g/t** (Table 1). At its peak in the 1880's Lyell had a population of 1070, and the town included 6 hotels, 2 churches, a post office, three newspapers, a sharebroker, 2 banks and numerous shops³.

The **Alpine United** mine was worked by adits and underground shafts from outcrop down to the No 9 Level. The vein is reported as being up to 15m in width, with two 45° north plunging ore shoots worked along a maximum strike length of about 120m. Below the No 6 Level cross faulting disrupted the main vein and despite some indication on the nature of the throw displacement, this richer zone was not rediscovered. Examination of the Alpine longitudinal section indicates that the ore had split into three narrower discrete shoots at depth (Figure 2), with a possibly steeper plunge from that displayed in the upper levels.

In 1905 the mine became unprofitable due to the vein becoming disrupted by faulting and diminished in both continuity and grade. The mine was abandoned at a total vertical depth of approximately 490m below surface.



In about 1915, a 120m long crosscut was driven to the Alpine line of mineralisation to intersect the reef about 450m north of the **Alpine United** mine. Several gold bearing leaders were intersected, but the target zone was found to contain only weakly mineralised, very broken (faulted?) bouldery quartz. A second adit was then established at a further depth of 75m and 360m further north, to drive along the projected line of the Alpine vein. This second adit intersected some blocks of solid quartz, although these appear to be of irregular width up to that of the drive (estimated ~1-1.5m) and reported to assay up to **9 g/t** gold. Work was suspended in 1921.

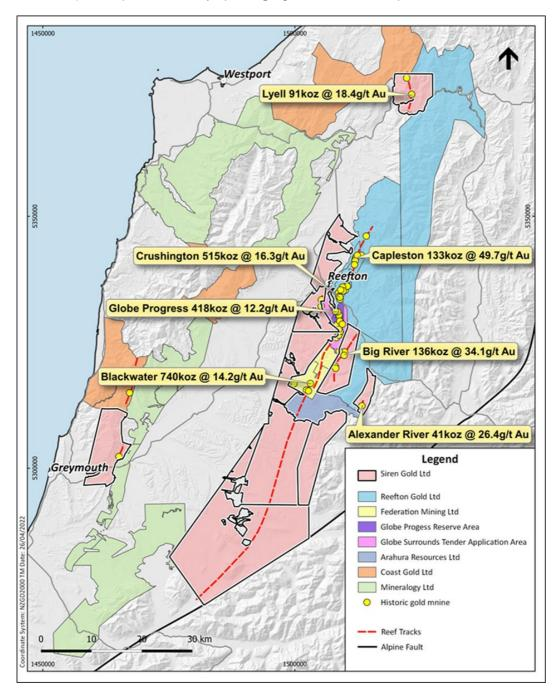


Figure 1. Reefton Tenement map.

^{1.} Steph Russell 2020: www.theprow.org.nz/yourstory/lyell.

^{2.} Nelson Weekly. https://nelsonweekly.co.nz/2020/02/gold-digger-unearths-a-gem/

^{3.} John Barry 1995. The Geology & Mining History of the Alpine United Reef, Lyell Goldfield



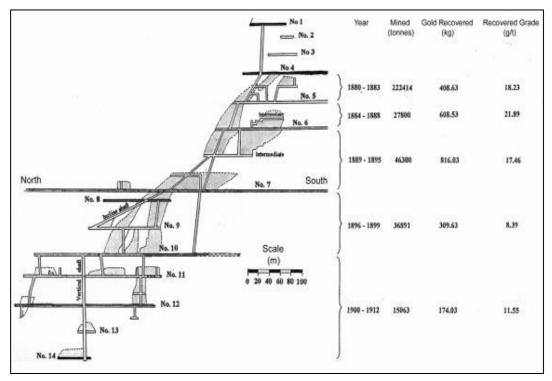


Figure 2. Longitudinal section and grade distribution of the Alpine United mine workings.

Several other small mines, such as the **Break of Day**, **Tyrconnell**, and **United Italy**, also operated historically north of the **Alpine United** mine. These are reported to have worked high grade quartz leaders up to about 10cm width and they produced only small tonnages (Table 1).

Three historical quartz reef mines; **Titchborne**, **Victor Emanual** and the **United Victory**, were located further north. Not much is known about the **Titchborne** and **Victor Emanual** although excerpts from historical newspapers indicate they worked quartz reefs around 1880 with mines services by the **Titchborne** stamper battery. The **United Victory** mine was worked over at least two levels with the No. 2 drive connecting to the creek and stamper battery (Figure 3).

An 1882 mining claim map of the Lyell Goldfield shows three distinct trends of claims (Figure 4). The **Titchborne** and **Victor Emanuel** mines are located in the north-westernmost trend. **The United Victory** mine is located in the central trend of claims that trends over **Mt Lyell** south into Eight Mile Creek. The easternmost set of mining claims hosts the **Alpine United** mine and covers the along strike extension of the Alpine Anticline.



Table 1. Main historical producing mines at Lyell.

Mine	Quartz crushed (t)	Production (oz)	Au Grade (g/t)		
Alpine United	149,024	80,514	17		
Lyell Creek	135	450	104		
Break of Day	2,180	4,598	66		
Croesus	2,773	1,897	21		
Tyrconnell	201	1,672	259		
United Italy	United Italy 513		69		
Total 154,826		91,350	18.4		



Figure 3. United Victory stamper battery found by Siren Geologists.





Figure 4. 1882 Lyell Goldfield mining claim map.

Recent Exploration

Geological and structural mapping has been undertaken over **6km strike** extent of permit. Prior to Siren, the only structural analysis was undertaken by Barry (1995) with a primary focus on the historic **Alpine United** mine. Barry interpreted the **Alpine United** mine to be hosted in a tight upright anticline. Mapping by Siren had a particular focus on determining the wider structure of Greenland Group sediments within the permit. The Greenland Group bedding is shown to be folded into a series of north trending folds with east dipping axial planes in the south and west dipping axial planes in the north of the permit (Figure 5). This is very similar to **Alexander River**, with east dipping axial planes and the **Bull** and **McVicar** east dipping mineralised shoots in the south, and west dipping axial planes and **Loftus-McKay**, **McVicar** and **Bull West** dipping shoots in the north.

The main structure of significance identified during mapping is the Alpine Anticline. This fold extends along the length of the permit. Quartz veining in the Lyell Creek, Irishmans Creek, and in adits 300m south of Eight Mile Creek are bedding parallel, suggesting a saddle reef system developed in the hinge zone. Quartz veins are mostly milky with occasional smoky grey patches and contain rare fine pyrite and arsenopyrite. Vein thickness is commonly 0.1-0.4m although 1-4m wide quartz veins have been observed.



Rhombic arsenopyrite up to 4mm in size has been found in all outcrop and float between Lyell Creek and Mt Lyell. Soil geochemistry indicates the width of **arsenopyrite mineralisation may exceed 100m in thickness**. Assays from multiple rock chip samples of both quartz veining and arsenopyrite mineralised Greenland Group along the strike of Alpine Anticline return Au grades near or below detection limits.

Soil sampling to date has confirmed a continuous zone of **strong arsenic soil anomaly extending over 5kms** along the Alpine Anticline (Figure 6), while gold anomalism along the Alpine anticline is patchy (Figure 7). This is consistent with the field mapping. However, recent soil sampling shows a NW trending gold anomaly that intersects the anticline around the **Alpine United** mine. **The anomaly extends for over 3kms**, as shown by the red dotted line in Figures 6 and 7, where it potentially intersects a syncline around the **United Victory** mine. The **Break of Day** mine is also located along this anomaly. The NW gold trend also lines up with the 1882 gold claims shown in Figure 4.

An outcrop of acicular arsenopyrite mineralisation was found at **Mt Lyell** along this gold anomaly, between the **United Victory** and **Break of Day** mines (Figure 7). The outcropping mineralised zone extends for around 50m along strike and may be up to **10m thick**. This mineralisation looks very similar to the disseminated acicular arsenopyrite mineralisation found at **Alexander River**. Rock chip results ranged from **0.7 to 8.6g/t Au**. A sample was also taken of small <5cm limonitic stained quartz veins in sandstone that assayed **6.2g/t Au**. These results are very encouraging, along with **visible gold** found in quartz float at the **Break of Day** mine 1km to the south (Figure 8).

The soil samples along the NW gold trend identify several anomalous areas shown by the white dotted circles in Figure 7. These may represent mineralised shoots similar to **Alexander River**.

In 2011 Auzex Resources Limited drilled six diamond holes in two areas 400m and 1km to the north of the **Alpine United** mine reef outcrop. These are the first and last holes to be drilled at Lyell. The best result was in ARD4 which intersected 2m @ 4.6g/t Au from 62m near the **Break of Day** mine. The **Break of Day** mine produced 4,600oz of gold at an average grade of 66g/t (Table 1).

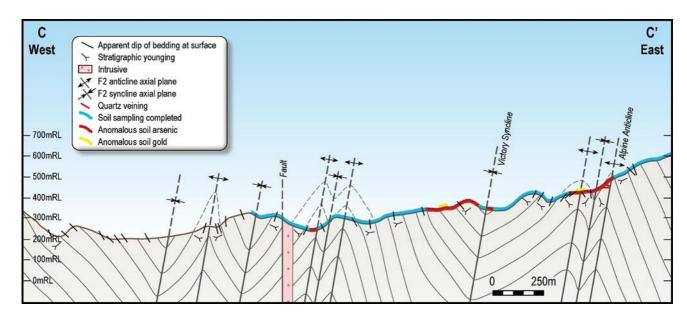


Figure 5. Cross section through the northern permit showing mapped folds with west dipping axial planes and soil geochemical anomalies.



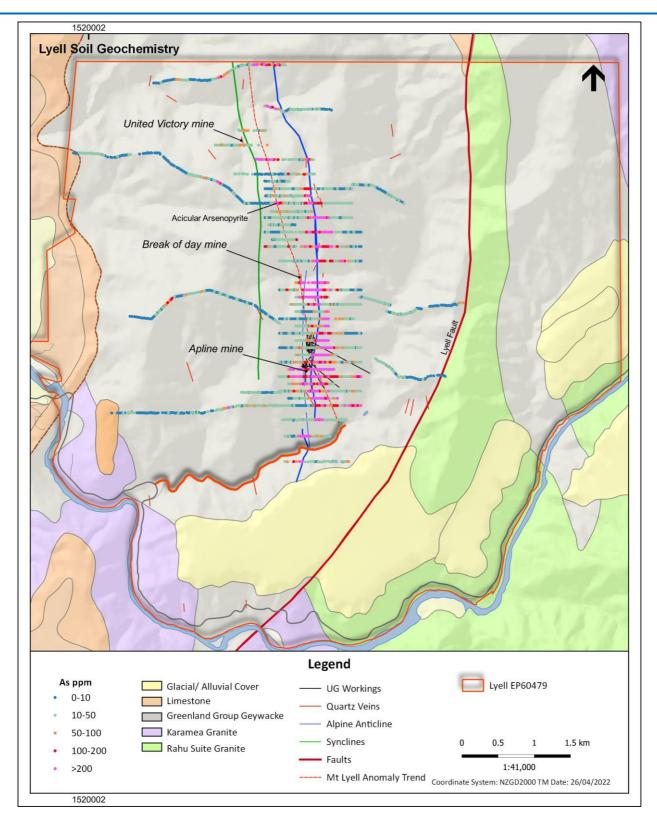


Figure 6. Arsenic soil geochemisty plan.



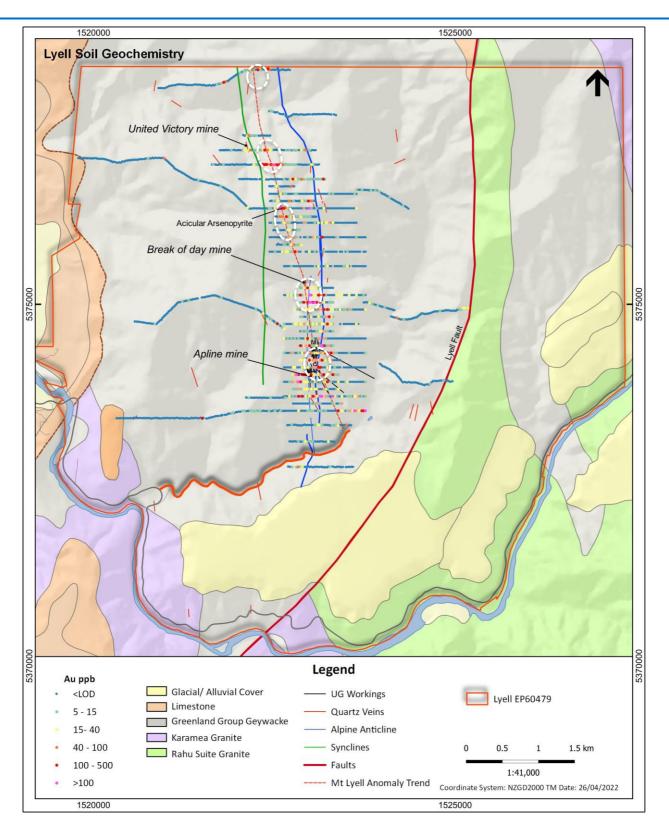


Figure 7. Gold soil geochemisty plan. White dotted elipses may represent mineralised shoots.





Figure 8. Free Gold in float from quartz reef near the Break of Day mine.

For further information, please visit www.sirengold.com.au or contact:

Brian Rodan – Managing Director

Phone: +61 (8) 6458 4200

Phone: +64 274 666 526

This announcement has been authorised by the Board of Siren Gold Limited.

Competent Person Statement

The information in this announcement that relates to mineral resources, exploration results and exploration targets, is based on, and fairly represents, information and supporting documentation prepared by Mr Paul Angus, a competent person who is a member of the Australasian Institute of Mining and Metallurgy. Mr Angus has a minimum of five years' experience which is relevant to the style of mineralisation and type of deposit under consideration and to the activity which he is undertaking to qualify as a competent person as defined in the 2012 Edition of the Joint Ore Reserves Committee Australasian Code for Reporting of Exploration Results, Mineral Resources and Ore Reserves. Mr Angus is a related party of the Company, being the Technical Director, and holds securities in the Company. Mr Angus has consented to the inclusion in this announcement of the matters based on his information in the form and context in which it appears.

JORC Code, 2012 Edition - Table 1

Section 1 Sampling Techniques and Data

(Criteria in this section apply to all succeeding sections.)

Note: The information in Table 1 for work completed by Ausex is based on information provided in Ausex Resources Ltd public reports.

MR4546. 2010 Annual Technical Report for Lyell. Ausex Resources (NZ) Pty Limited 2010.

MR4845. Annual Exploration Report EP 40732 – Lyell, Ausex Resources (NZ) Pty Limited 2012.

Criteria	JORC Code Explanation	Commentary
Sampling techniques	 Nature and quality of sampling (e.g. cut channels, random chips, or specific specialised industry standard measurement tools appropriate to the minerals under investigation, such as down hole gamma sondes, or handheld XRF instruments, etc). These examples should not be taken as limiting the broad meaning of sampling. Include reference to measures taken to ensure sample representivity and the appropriate calibration of any measurement tools or systems used. Aspects of the determination of mineralisation that are Material to the Public Report. In cases where 'industry standard' work has been done this would be relatively simple (e.g. 'reverse circulation drilling was used to obtain 1 m samples from which 3 kg was pulverised to produce a 30 g charge for fire assay'). In other cases, more explanation may be required, such as where there is coarse gold that has inherent sampling problems. Unusual commodities or mineralisation types (e.g. submarine nodules) may warrant disclosure of detailed information. 	 Soil samples were collected with a spade. The B-zone was targeted with around 1-1.5kg collected. Siren soil samples were sent to SGS Westport for processing and gold was analysed by SGS Waihi. Multi-element analysis was completed by Siren on the laboratory pulps using a pXRF. Rock chip samples were sent to SGS Westport for processing and gold was analysed by SGS Waihi or SGS Macraes. Multi-element analysis was completed by Siren on the laboratory pulps using a pXRF. Diamond core (DC) was used to obtain samples for geological logging and sampling. DC core samples were split in half using a core saw at 1m intervals in mineralisation and 2m intervals in host rock. Core samples were pulverised to >95% passing 75µm to produce a 30g charge for fire assay for Au at SGS in Waihi. Multi-elements were completed by SGS Waihi
Drilling techniques	Drill type (e.g. core, reverse circulation, open-hole hammer, rotary air blast, auger, Bangka, sonic, etc) and details (e.g. core diameter, triple or standard tube, depth of diamond tails, face-sampling bit or	Diamond drilling with DC diameters included PQ (96mm), HQ (63mm) and NQ (47.6mm) and are tripled tubed. Drilling was helicopter supported and completed by Horizon drilling.

Criteria	JORC Code Explanation	Commentary
	other type, whether core is oriented and if so, by what method, etc).	 Drilling is helicopter supported. The HQ and PQ core are orientated using ACE orientation and survey tool with surveys completed every 30m.
Drill sample recovery	 Method of recording and assessing core and chip sample recoveries and results assessed. Measures taken to maximise sample recovery and ensure representative nature of the samples. Whether a relationship exists between sample recovery and grade and whether sample bias may have occurred due to preferential loss/gain of fine/coarse material. 	 Full run and geotechnical logging with total core recoveries, RQD and core loss is recorded for each drill run. Core occurs around old workings where there are voids. Core recoveries, RQDs and core photos were not included in Aurex's 2012 report.
Logging	 Whether core and chip samples have been geologically and geotechnically logged to a level of detail to support appropriate Mineral Resource estimation, mining studies and metallurgical studies. Whether logging is qualitative or quantitative in nature. Core (or costean, channel, etc) photography. The total length and percentage of the relevant intersections logged. 	 All DC are logged for lithology, weathering, bedding, structure, alteration, mineralisation, jointing, colour and grain size using a standard set of inhouse logging codes and templates. The logging method is quantitative. All core trays were photographed prior to core being sampled.
Sub-sampling techniques and sample preparation	 If core, whether cut or sawn and whether quarter, half or all core taken. If non-core, whether riffled, tube sampled, rotary split, etc and whether sampled wet or dry. For all sample types, the nature, quality, and appropriateness of the sample preparation technique. Quality control procedures adopted for all subsampling stages to maximise representativity of samples. Measures taken to ensure that the sampling is representative of the in-situ material collected, including for instance results for field duplicate/second-half sampling. Whether sample sizes are appropriate to the grain size of the material being sampled. 	 DC sample intervals were marked on the core, which was sawn in half lengthways with a diamond cutting saw. The resulting core was taken for the laboratory sample and remaining core was archived in the core box. The DC (2-3 kg) sample sizes are considered appropriate to the grain and particle size for representative sampling. No information on drill core QA/QC is included in the Ausex reports. Standards samples were submitted were DC, but no analysis of the standards is provided. Sample preparation of DC samples by SGS Laboratories in Westport comprises; drying, crushing, splitting (if required) and pulverising to obtain analytical sample of 250g with >95% passing 75 µm where Au is assayed by 30g fire assay by SGS Waihi. Arsenic and antinomy were analysed by Aqua regia digest.
Quality of assay data and	The nature, quality and appropriateness of the assaying and laboratory procedures used and whether the technique is considered partial or total.	Ausex Soil samples were sent to ALS in Brisbane to be analysed for gold and multi-elements. Multi-element used mass spectroscopy ME-MS62s, with the lower detection limits in ppm: Ag (0.02), As (2), Bi(0.01), Sb(0.05), Mo(0.05), Cu (0.2),

Criteria	JORC Code Explanation	Commentary
laboratory tests	 For geophysical tools, spectrometers, handheld XRF instruments, etc, the parameters used in determining the analysis including instrument make and model, reading times, calibrations factors applied and their derivation, etc. Nature of quality control procedures adopted (e.g. standards, blanks, duplicates, external laboratory checks) and whether acceptable levels of accuracy (i.e. lack of bias) and precision have been established. 	 Pb (0.5), Zn (0.5) Sn and W (0.1). Fire Assay Au-AA21 (Townsville laboratory): with the lower detection limit in ppm: Au (0.001). For DC no QA/QC information is provided in Auzex reports. Siren soils were sent to SGS for sample preparation and gold analysis. Multi-element analysis was completed by Siren with a pXRF on the returned laboratory pulps. Siren has a full working pXRF protocol and QAQC procedures for operation of the pXRF for analysis of pulps and samples. PXRF standards and blanks for used as well duplicate data being taken every 25 samples.
Verification of sampling and assaying	 The verification of significant intersections by either independent or alternative company personnel. The use of twinned holes. Documentation of primary data, data entry procedures, data verification, data storage (physical and electronic) protocols. Discuss any adjustment to assay data. 	All laboratory assay results were received by ARL stored in both CSV and laboratory signed PDF lab certificates.
Location of data points	 Accuracy and quality of surveys used to locate drillholes (collar and down-hole surveys), trenches, mine workings and other locations used in Mineral Resource estimation. Specification of the grid system used. Quality and adequacy of topographic control. 	 Collars picked up by Handheld GPS units in New Zealand Transverse Mercator 2000 (NZTM). The RL's were assigned from the LiDar DTM.
Data spacing and distribution	 Data spacing for reporting of Exploration Results. Whether the data spacing, and distribution is sufficient to establish the degree of geological and grade continuity appropriate for the Mineral Resource and Ore Reserve estimation procedure(s) and classifications applied. Whether sample compositing has been applied. 	 Ausex Soil samples were collected from 24 E-W lines, 100-200m apart with 25m sample spacing for a total of 881 samples. Siren soil samples were collected from E-W lines, 100-200m apart with 20m sample spacing and selective 10m sample spacing over anomalies. Regional soil samples were collected from E-W trending ridges and spurs where possible at 20m sample spacings. A total of 1,300 samples have been collected. Only 6 diamond holes were drilled in two locations.
Orientation of data in relation to geological structure	 Whether the orientation of sampling achieves unbiased sampling of possible structures and the extent to which this is known, considering the deposit type. If the relationship between the drilling orientation and the orientation of key mineralised structures is considered to have introduced a sampling bias, this should be assessed and reported if material. 	 The soil lines are orthogonal to the mineralisation trends and the sample spacing is considered appropriate. Two sets of E-W scissor holes were drilled to confirm the orientation of the mineralisation at each location.
Sample security	The measures taken to ensure sample security.	Unknown.

Criteria	JORC Code Explanation	Commentary
Audits or reviews	The results of any audits or reviews of sampling techniques and data.	No review of sampling techniques and data of recent sampling has been undertaken yet.

Section 2 Reporting of Exploration Results (Criteria listed in the preceding section also apply to this section.)

Criteria	JORC Code Explanation	Commentary
Mineral tenement and land tenure status	 Type, reference name/number, location and ownership including agreements or material issues with third parties such as joint ventures, partnerships, overriding royalties, native title interests, historical sites, wilderness or national park and environmental settings. The security of the tenure held at the time of reporting along with any known impediments to obtaining a licence to operate in the area. 	• The Company's tenements, both granted (7), and applications (2), are shown in Figure 1 of this announcement. All RRL tenements or applications are 100% owned by RRL. All the tenements are within the Department of Conservation (DoC) estate. Minimum Impact Activity (MIA) Access Agreements have been issued by DoC for Alexander River, Big River, Lyell, Reefton South and Golden Point. DoC Access Agreements (AA) that allows drilling have been granted for Alexander River (47 drill pads), Big River (40 drill pads) and Golden Point (22 pads). An AA application for Lyell will be lodged in Q2 2022.
Exploration done by other parties	Acknowledgment and appraisal of exploration by other parties.	 All exploration prior to 2021 was completed and documented by Ausex Resources Pty Limited. Exploration from 2021 was completed by Siren. The West Coast Airborne Magnetic Survey, acquired by NZ government during the period between April 2011 and March 2013 was completed by Thomson Aviation. The survey was conducted in two blocks and in three sections totalling 86,763 km² along the West Coast of South Island. Please refer to MR5000 for more details about the technical data and acquisition reports for the survey.
Geology	Deposit type, geological setting and style of mineralisation.	 Gold mineralisation in the Reefton and Lyell Goldfields is structurally controlled; the formation of the different deposit types is interpreted to be due to focussing of the same hydrothermal fluid into different structural settings during a single gold mineralisation event, however, some of the deposits (e.g. Globe-Progress, Big River) appear to have been re-worked, with gold and sulphide mineral remobilisation having occurred during a later phase of brittle deformation. In general, two end members of mineralisation styles exist, the "Blackwater Style" is comprised of relatively undeformed quartz lodes; whilst the "Globe-Progress Style" comprises highly deformed quartz - pug breccia material with a halo of disseminated sulphide mineralisation. Three main structural deposit types appear to occur in the Reefton Goldfield. The Globe-Progress deposit occupies a distinct structural setting, where there is a clear

Criteria	JORC Code Explanation	Comme	entary								
		•	striking G shear zor deposition low-grade now surro movemer recrystalli River dep dissemina The seco Scotia, G plunging reverse s attitude o dilatant zo small. Mo types, for those dep The third are typical formed w under stri dilation and deposition of the string dilation are string di	lobe-Programe. The generalise mineralise bunds the control of a mineralise bunds the consit shows atted sulphineral and consent these depones or fluors med in smoosit types deposit types deposit types hen an ear ke-slip model.	ress signatures signatures content of the color of the co	hear zony of the worker parage in the parage	ne. The far fault structoraneously all rocks. It is sore body presence med the hopenesis to as extensive however, ally sub-eallel or subtail allowed the substant of the subst	ult splays of ture has all vith shear of the broad of the broad of fluids, where the globe-Program of the broad of these are the conomic. To parallel to the formation sequently all-scale verive structures of the properties of th	off the Orient owed dilation owed dilation owed dilation owed dilation owed disseminated to have be highlighted to have be highlighted to some owenent cresoned dilation owed dilation o	efines the eatal-General on and quart hermal alter and mineralisate of formed last formed for the factor of the fa	Gordon tz vein ation, and ation that by later sation and ne Big ct that the uth, steeply med in . The ones, nd to be deposit ducive to ures, which d to have weakness s for
Drillhole Information	A summary of all information material to the understanding of the exploration results including a		F	N. a.	- DI		II Drillhol		01-1-1	0	D.11 D.1.
miomation	understanding of the exploration results including a tabulation of the following information for all	Hole	Easting	Northing	RL (==)	EOH	Azimuth	Inclination	Started	Completed	Drill Rate
	Material drillholes:	4554	(NZMG)	(NZMG)	(m)	(m)	(°T)	(°)	47/00/0044	04/00/0044	(m/day)
	o easting and northing of the drillhole collar	ARD1	2433011	5936621 5936621	703	149.9	270	-60	17/03/2011	31/03/2011	10.0
	 elevation or RL (Reduced Level – elevation above sea level in metres) of the drillhole collar 	ARD2 ARD3	2433011 2432915	5936648	703 688	127.1 105.0	090 090	-60	01/04/2011 17/04/2011	15/04/2011 28/04/2011	9.1
	 dip and azimuth of the hole 			5936621				-60			
	o down hole length and interception depth	ARD4	2433011		703	99.1	060	-55	01/05/2011	20/05/2011	5.0
	 hole length. If the exclusion of this information is justified on the	ARD5	2433153	5936173	630	127.0	270	-60	24/05/2011	01/06/2011	14.1
	basis that the information is not Material and this exclusion does not detract from the understanding of the report, the Competent Person should clearly	ARD6	2433049	5936153	693	140.0	090	-60	03/06/2011	17/06/2011	14.0

Criteria	JORC Code Explanation	Commentary							
	explain why this is the case.								
Data aggregation methods	In reporting Exploration Results, weighting averaging techniques, maximum and/or minimum grade truncations (e.g. cutting of high grades) and cut-off grades are usually Material and should be	•	intercepts, hence, any potential sample length bias has been accounted for.						
	stated.		Drillhole	From (m)	To (m)	Interval (m)	Au g/t		
	Where aggregate intercepts incorporate short		ARD01	38	39	1	0.20		
	lengths of high-grade results and longer lengths of		ARD01	110	111	1	0.16		
	low-grade results, the procedure used for such aggregation should be stated and some typical		ARD02	4	6	2	0.23		
	examples of such aggregations should be shown in		ARD02	25	26	1	0.13		
	detail.		ARD02	46	47	1	0.23		
	The assumptions used for any reporting of metal		ARD02	59	60	1	0.33		
	equivalent values should be clearly stated.		ARD02	62	63	1	1.66		
			ARD02	73	74	1	1.23		
			ARD03	64	66	2	0.12		
			ARD04	49	51	2	0.13		
			ARD04	62	64	2	4.60		
			ARD05	400 5		ficant results			
			ARD06	102.5	104	1.5	0.30		
		AKD	ARD06	70	71	1	0.17		
Relationship between mineralisation widths and intercept lengths	 These relationships are particularly important in the reporting of Exploration Results. If the geometry of the mineralisation with respect to the drillhole angle is known, its nature should be reported. If it is not known and only the down hole lengths are reported, there should be a clear statement to this effect (e.g. 'down hole length, true width not known'). 	•	The true widths	s are not kn	own. Only	downhole leng	ths are repo	rted.	
Diagrams	Appropriate maps and sections (with scales) and tabulations of intercepts should be included for any significant discovery being reported These should include, but not be limited to a plan view of drillhole collar locations and appropriate sectional views.	•	See Figures 5,	6 and 7 inc	cluded in th	nis announcem	ent.		
Balanced reporting	 Where comprehensive reporting of all Exploration Results is not practicable, representative reporting of both low and high grades and/or widths should 								

Criteria	JORC Code Explanation	Commentary
	be practiced to avoid misleading reporting of Exploration Results.	
Other substantive exploration data	Other exploration data, if meaningful and material, should be reported including (but not limited to): geological observations; geophysical survey results; geochemical survey results; bulk samples – size and method of treatment; metallurgical test results; bulk density, groundwater, geotechnical and rock characteristics; potential deleterious or contaminating substances.	Not applicable
Further work	 The nature and scale of planned further work (eg tests for lateral extensions or depth extensions or large-scale step-out drilling). Diagrams clearly highlighting the areas of possible extensions, including the main geological interpretations and future drilling areas, provided this information is not commercially sensitive. 	 Regional and infill soil sampling and structural mapping will continue along the length of the permit. There will be a focus on rock chip sampling and handheld trenching along the new gold trend. Diamond drilling is planned inQ4 2022.