

Quarterly Presentation

31 January 2023

ASX: SNG



Disclaimer and Forward-looking Statements



These presentation materials and the accompanying verbal presentation (together, the Presentation Materials) have been prepared by Siren Gold Limited ACN 619 211 826 (Company).

These Presentation Materials are for information purposes only. The Presentation Materials do not comprise a prospectus, product disclosure statement or other offering document under Australian law (and will not be lodged with the Australian Securities and Investments Commission) or any other law. The Presentation Materials also do not constitute or form part of any invitation, offer for sale or subscription or any solicitation for any offer to buy or subscribe for any securities nor shall they or any part of them form the basis of or be relied upon in connection therewith or act as any inducement to enter any contract or commitment with respect to securities. These Presentation Materials do not constitute an offer to sell or a solicitation to buy, securities in the United States of America.

The Presentation Materials are not investment or financial product advice (nor tax, accounting, or legal advice) and are not intended to be used for the basis of making an investment decision. Recipients should obtain their own advice before making any investment decision.

Certain statements contained in the Presentation Materials, including information as to the future financial or operating performance of the Company and its projects, are forward looking statements: a) are necessarily based upon several estimates and assumptions that, while considered reasonable by the Company, are inherently subject to significant technical, business, economic, competitive, political; and social uncertainties and contingencies; b) involve known and unknown risks and uncertainties that could cause actual events or results to differ materially from estimated or anticipated events or results reflected in such forward-looking statements; and c) may include, among other things, statements regarding estimates and assumptions in respect of prices, costs, results and capital expenditure, and are or may be based on assumptions and estimates related to future technical, economic, market, political, social and other conditions. The Company disclaims any intent or obligation to publicly update any forward-looking statements, whether as a result of new information, future events or results or otherwise. The words "believe", "expect", "anticipate", "indicate", "contemplate", "target", "plan", "intends", "continue", "budget", "estimate", "may", "will", "schedule" and similar expressions identify forward looking statements. All forward looking statements contained in the Presentation Materials are qualified by the foregoing cautionary statements. Recipients are cautioned that forward looking statements are not guarantees of future performance and accordingly recipients are cautioned not to put undue reliance on forward looking statements due to the inherent uncertainty therein.

The Company has prepared the Presentation Materials based on information available to it at the time of preparation. No representation or warranty, express or implied, is made as to the fairness, accuracy or completeness of the information, opinions and conclusions contained in the Presentation Materials. To the maximum extent permitted by law, the Company, its related bodies corporate (as that term is defined in the Corporations Act 2001 (Commonwealth of Australia)) and the officers, directors, employees, advisers and agents of those entities do not accept any responsibility or liability including, without limitation, any liability arising from fault or negligence on the part of any person, for any loss arising from the use of the Presentation Materials or its contents or otherwise arising in connection with it.

COMPETENT PERSONS STATEMENT

The information contained in this report relating to exploration results, exploration targets and mineral resources has been previously reported by the Company; Global Resource Reaches Key 1 Moz Milestone – 30 January 2023; More high-grade Gold and Stibnite intersected at Auld Creek – 24 January 2023; Metallurgical Results an Process Plant Scoping Study Update – 20 January 2023; Granting of the Cumberland EP – 21 December 22; New high-grade Gold and Stibnite intersected at Auld Creek – 3 November 2022; Sams Creek Mineral Resource Estimate exceeds 800,000oz at higher grade – 17 November 22; New high-grade Gold and Stibnite intersected at Auld Creek – 3 November 2022; Alexander River and Big River progress – 28 October 2022; Higher exceeds 800,000oz at higher grade Gold and Stibnite intersected at Auld Creek – 4 October 2022; Alexander River and Big River progress – 28 October 2022; Higher exceeds 800,000oz at higher grade Gold and Stibnite intersected at Auld Creek – 3 November 2022; Alexander River and Big River progress – 28 October 2022; Higher exceeds 800,000oz at higher grade Gold and Stibnite intersected at Auld Creek – 3 November 2022; Alexander River and Big River progress – 28 October 2022; Higher exceeds 800,000oz at higher grade – 17 Gold Pigher grade Gold and Stibnite intersected at Auld Creek – 3 November 2022; Alexander River and Big River Progress – 28 October 2022; Higher exceeds 800,000oz at higher grade – 17 July 22; Exceptional high-grade Gold and Stibnite intersected at Auld Creek – 3 November 2022; Alexander River and Big River Progress – 28 October 2022; Higher exceeds 800,000oz at higher grade – 17 July 22; Exceptional high-grade Gold and Stibnite intersected at Auld Creek – 3 November 2022; Alexander River – 6 July 22; Exceptional Big River Progress – 28 October 2024; Alexander River – 6 July 22; Exceptional Big River Progress – 28 July 22; Exceptional Big

Siren Gold



New Zealand Explorer



FOCUSED ON HIGH GRADE REEFTON GOLDFIELD & SAMS CREEK PORPHYRY ~1100km² tenement package

Large historic goldfield closed during WWII



EXTREMELY UNDER-EXPLORED

HIGHLY PROSPECTIVE

+35km long structural corridor

Little previous exploration



PROVEN MINING ADDRESS

Previous Gold production + 2Moz @ ~16g/t

High Grade Antimony

84 UG mines

+8 Million Ounces Alluvial



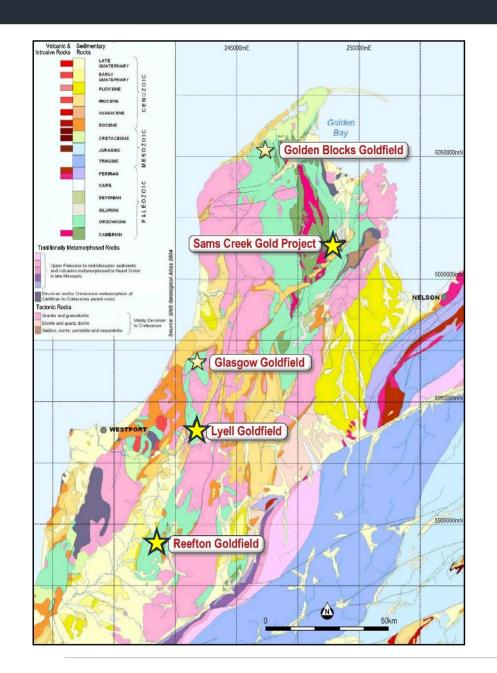
SEVEN INDIVIDUAL MINE POTENTIAL AREAS

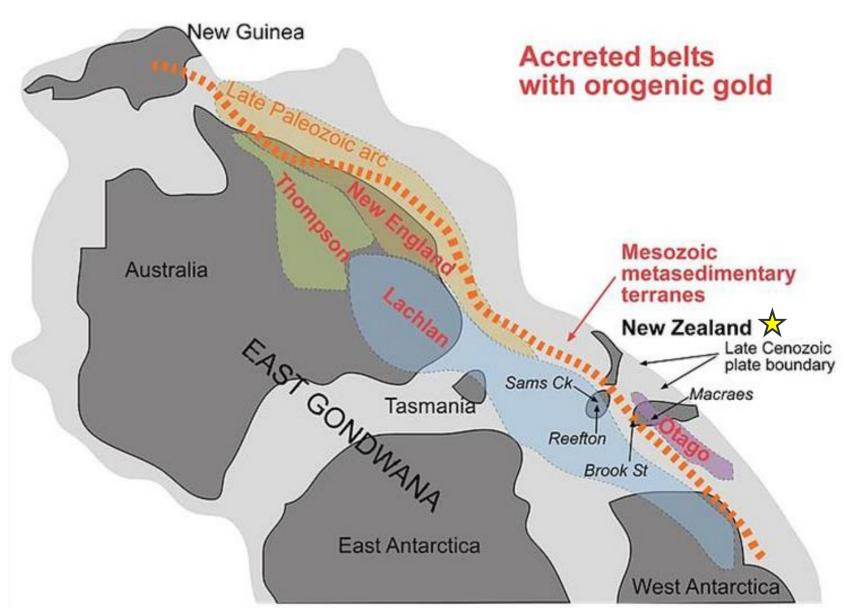
Alexander River
Big River
Lyell Goldfield
Auld Creek
Cumberland
Reefton South
Sams Creek

ASX: SNG

Reefton & Sams Creek: Originally part of the Lachlan Fold Belt








Reefton Goldfield: 100 Years of Historical Mining

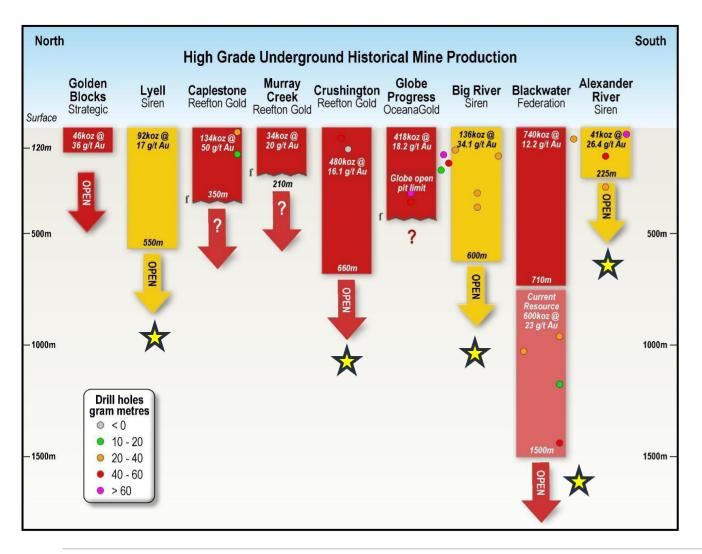




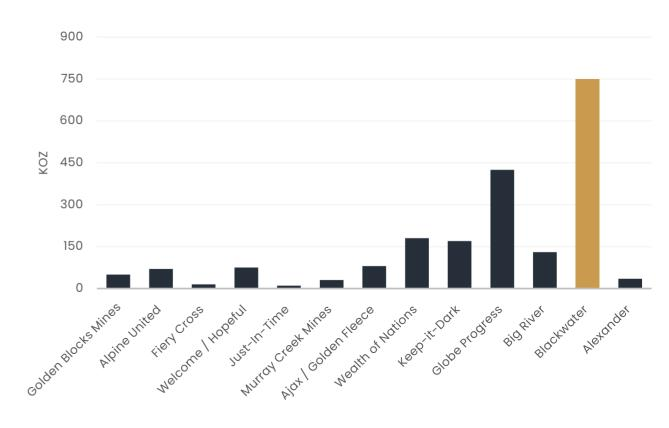
Reefton Goldfield: Unmined Potential Since WWII



Entire Reefton Goldfield Unexplored with Modern Techniques



Blackwater Mine closed 1952.



Ounces Recovered

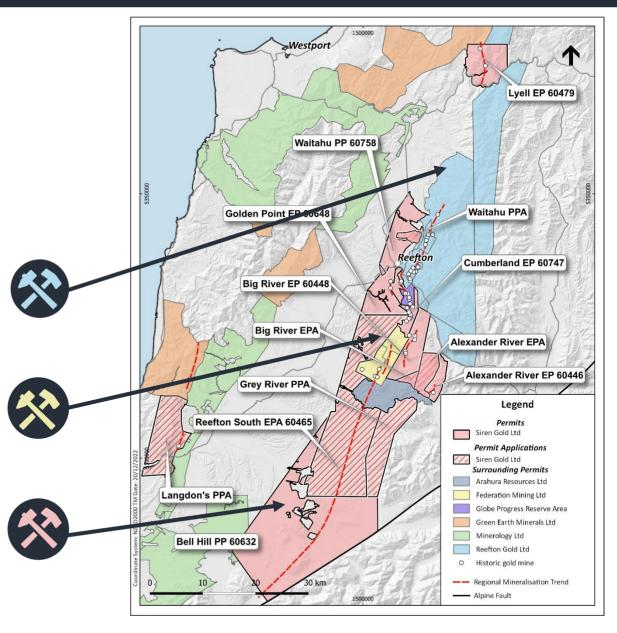
References

- Barry, J. 1993 . The history and mineral resources of the Reefton Goldfield. Ministry of Commerce Resource Information Report No 15
- OceanaGold, 2014. Preliminary Economic Assessment of the Blackwater Gold Project, Reefton NZ.
- Barry, J. 1995. Mining History and Geology of the Alpine Reef. Lyell Goldfield Procs AIMM NZ Conference 1996.
 - Strategic Elements, 2018. Golden Blocks presentation delivered to the AusIMM NZ. ASX Announcement 18 September 2018

Historical Reefton Goldfield: +35km long structural corridor



- Most mining ceased during WWII after recovering 2Moz gold @ 16g/t Au from underground.
- Alluvial mining produced 8M oz and continuing
- Siren Gold has a dominant 1,000 m² tenement package
- Neighbours are:
 - Reefton Goldfields Private, backed by Eric Sprott and Oliver Lennox-King
 - Federation Mining Limited Developing twin declines at the Blackwater mine.
 - Private company backed by Australian Super & NZ Govt
 - Siren Gold backed by Top 50 and the ASX
 - Supportive NZ government and Reefton is a large mining community



Stibnite: Reefton Goldfield contains significant Antimony

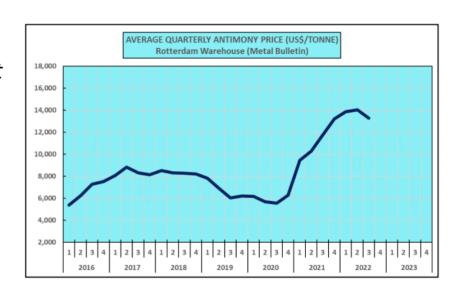




- Antimony is critical to the world's clean energy transition, especially the semiconductor and defence sectors.
- China and Russia combined produce approximately 82% of current world production.
- Antimony is a critical element in lithium-ion batteries and the next generation of liquid metal batteries that lead to scalable energy storage for wind and solar power.

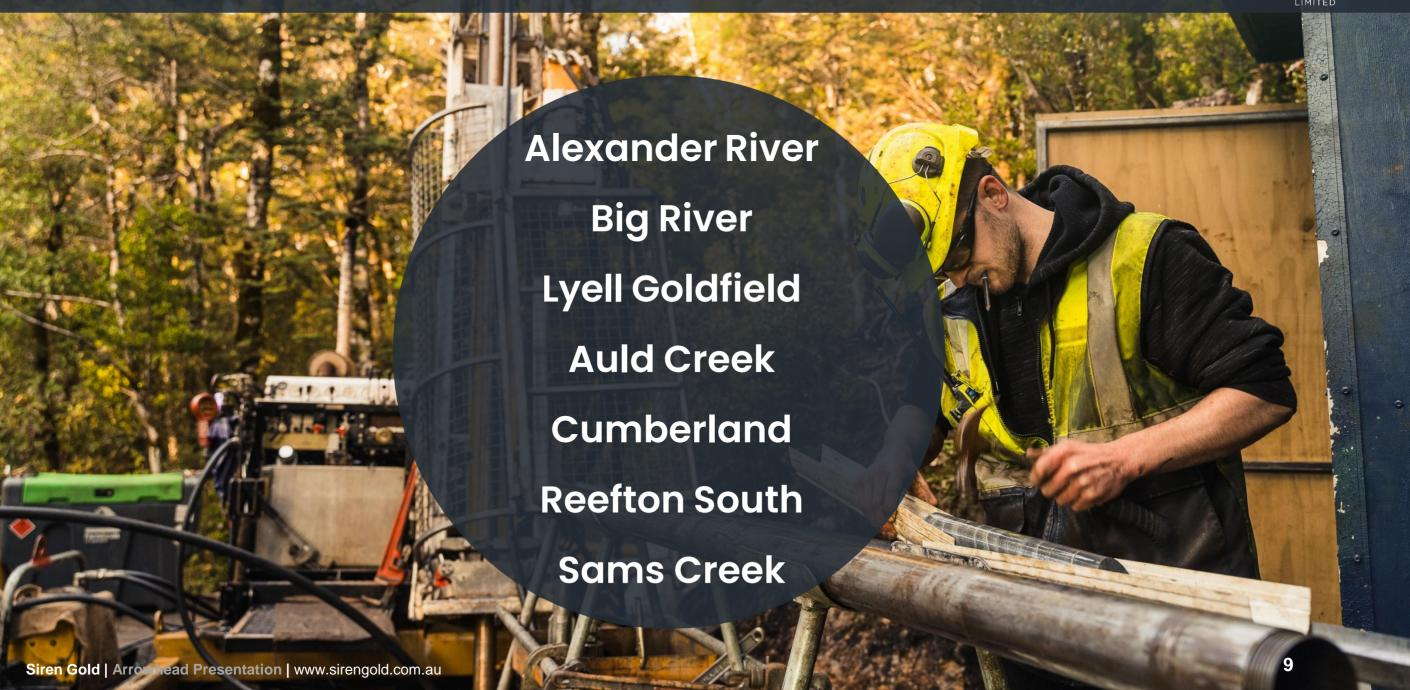


- Gold equivalent formula (AuEq = Au g/t + 2.36 x Sb %) used by Mandalay Resources Pty Ltd based on the Costerfield Mine VIC.
- Gold price of U\$\$1,750 per ounce, antimony price of U\$\$13,000 per tonne.



Siren Gold has Seven Key Projects

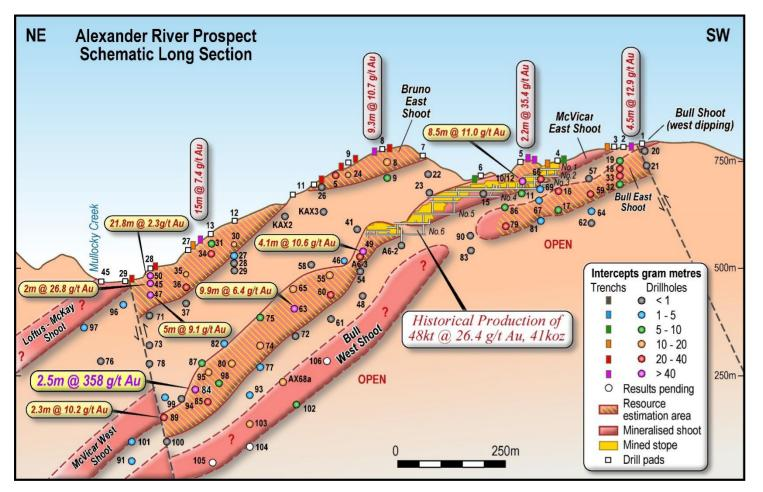




Alexander River Mine: Produced 41koz at 26.4g/t (15g/t Au Cut Off)



- Mine closed in 1942 due to WWII
- 1.2km quartz Reef trenching +800m long, 4m wide @ ~8g/tAu.
- Mineral Resource Estimate 170koz @ 5.0g/t Au



Best Drill Holes

2.5m @ 358g/tAu

3.0m @ 10.8g/t Au

8.0m @ 11.0g/t Au

2.0m @ 26.8g/t Au

4.1m @ 10.6g/t Au

5.0m @ 8.7g/t Au

2.1m @ 19.3g/t Au



Alexander River: McVicar West shoot 2.5m @ 358g/t Au



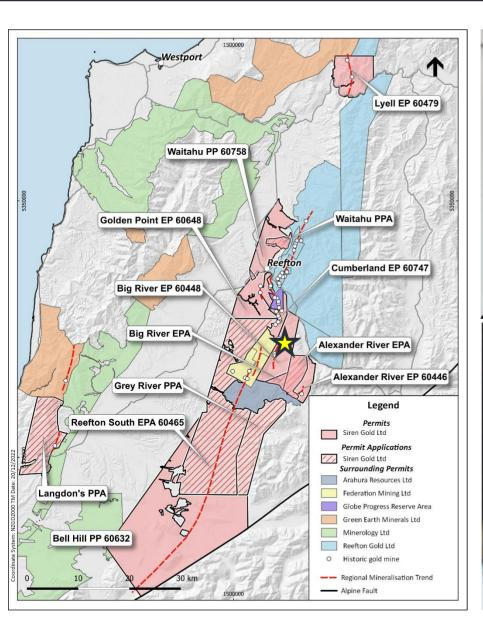







Big River: 4km+ Anomalous Strike Length







1510002

1508002

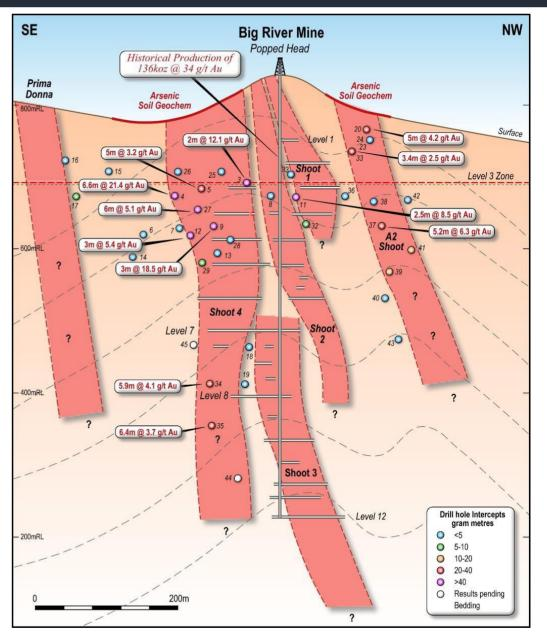
Big River: Produced 136koz @ 34.1g/t Au (15g/t Au Cut Off)



- Mined closed during WW II in 1942
- Siren Exploration Target of 100-125koz @ 7-9g/t Au¹. Shoot 4 only
- Big River contains massive **Stibnite veins**
- Siren Maiden Resource Estimate Early 2023

6.6m @ 21.4g/t Au	Shoot 4
3.0m @ 18.5g/t Au	Shoot 4
2.0m @ 12.1g/t Au	Shoot 4
6.0m @ 5.1g/t Au	Shoot 4
5.9m @ 4.1g/t Au	Shoot 4
5.2m @ 6.3g/t Au	A2 Shoot
5.0m @ 4.2g/t Au	A2 Shoot
2.5m @ 8.5g/t Au	Shoot 1






Note 1: The potential quantity and grade of this Exploration Target is conceptual in nature as there has been insufficient exploration to estimate a Mineral Resource and it is uncertain if further exploration will result in the estimation of a Mineral Resource.

Lyell Goldfield: Produced 91,000 oz @ 18.4g/t up to 1911



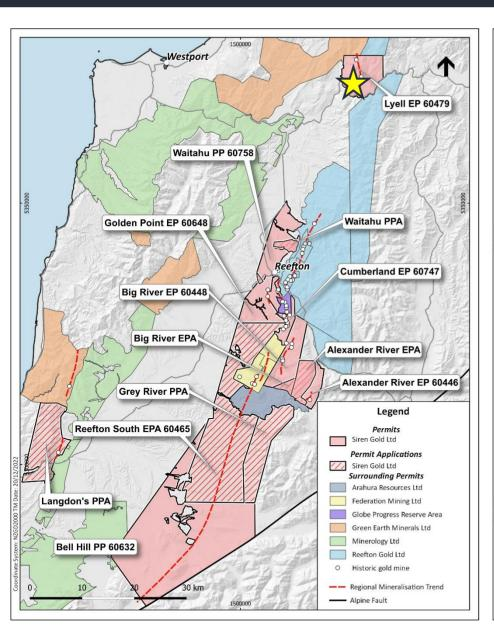
Lyell Goldfield Mine & Battery

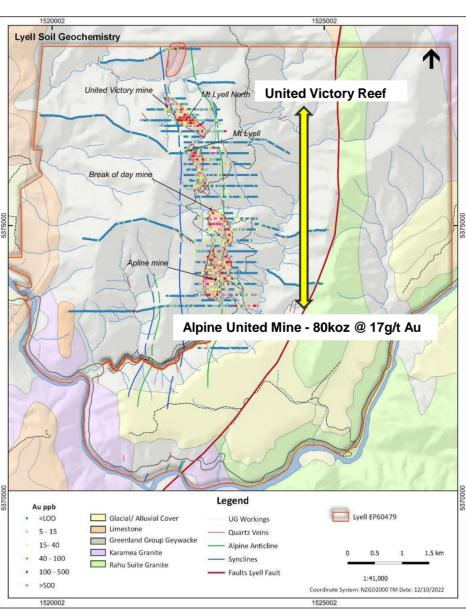




Lyell Goldfield: 4km strike from Alpine to Victory Mines








Mt Lyell North Trenches
7m @ 13.8g/t Au
8m @ 6.3 g/t Au



United Victory Reef Outcrop

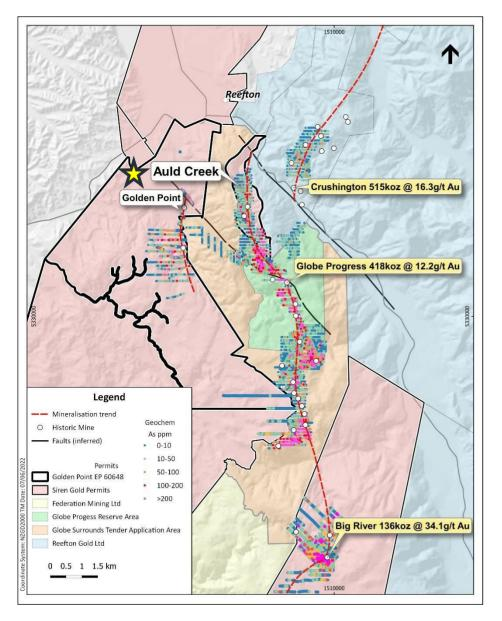
Lyell Goldfield: Victory Reef Gold Specimen Pieces





Auld Creek: 2km Anomalous Zone: Gold & Stibnite





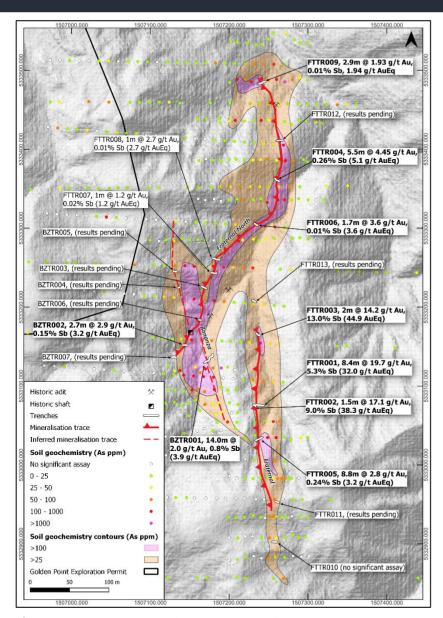






Auld Creek: 2km Anomalous Zone: Gold & Stibnite





Trench ID	Mineralised Zone	True Width (m)	Au g/t	Sb %	AuEq g/t²
FTTR001	Fraternal	8.4	19.7	5.3	32.0
FTTR002	Fraternal	1.5	17.1	9.0	38.3
FTTR003	Fraternal	Fraternal 2.0 14.2		13.0	44.9
FTTR004	Fraternal North	5.5	4.45	0.26	5.1
FTTR005	Fraternal	8.5	2.82	0.26	3.4
FTTR006	Fraternal North	1.7	3.61	0.01	3.6
BZTR001	Bonanza	14.0	2.0	0.82	3.9
including		6.0	2.5	1.55	6.2
BZTR002	Bonanza	2.5	2.61	0.15	3.0


Hole ID	Mineralised Zone	True Width (m) ¹	Au g/t	Sb %	AuEq g/t²
96DDAC001	Fraternal	0.6	1.0	7.90	19.6
96DDAC003	Bonanza West	0.6	4.65	<0.01	4.7
RDD0081	Fraternal	3.0	1.73	1.96	6.4
	Fraternal	6.0	2.24	0.11	2.5
RDD0081a	Fraternal	5.5	1.71	0.06	1.9
RDD0085	Fraternal	20.5	1.61	0.70	3.3
Incl		4.5	3.02	3.20	10.6
Incl		5.2	2.62	0.17	3.0
Incl		3.4	1.58	0.03	1.7
RDD0086	Fraternal	3.0	4.14	4.10	13.8
RDD0087	Fraternal	12.0	4.11	2.90	11.0
Incl		5.5	5.74	4.80	17.1
RDD0088	Fraternal	1.4	1.28	2.90	8.1

¹True widths are based on a sectional interpretation of the Fraternal mineralised zone dipping steeply (~85°) to the west. This dip may vary as more data becomes available and the true widths may change.

Auld Creek: Trenching (8.4m @ 32.0g/t AuEq) FTTR001



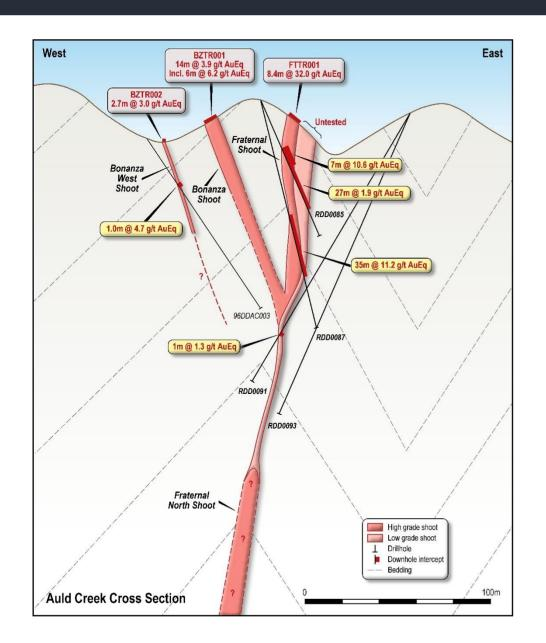
8.4m @ 19.7g/t Au, 5.3% Sb - 32.0 g/t AuEq

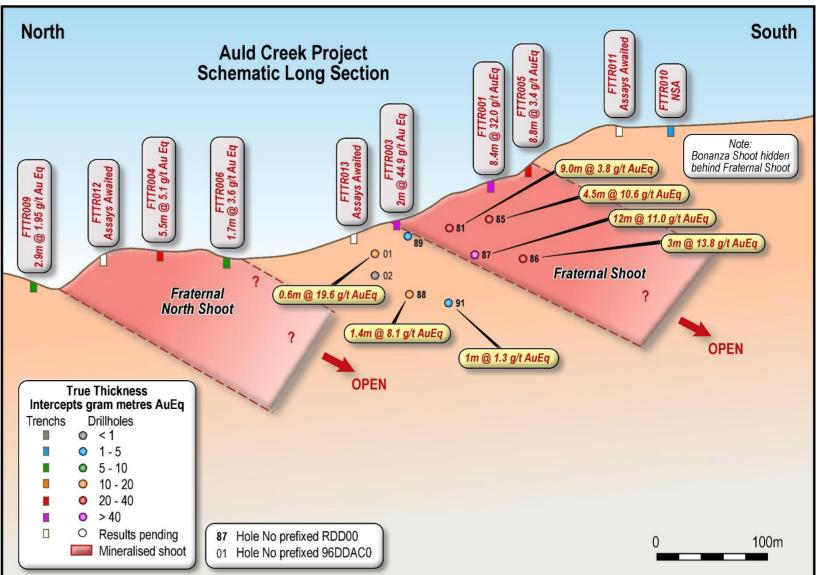


Gold equivalent formula ($AuEq = Au g/t + 2.36 \times Sb \%$) used by Mandalay Resources Ltd for the Costerfield mine (refer Mandalay Website). The formula is based on a gold price of US\$1,750 per ounce, antimony price of US\$13,000 per tonne and metal recoveries of 93% for gold and 95% for antimony.

Auld Creek: 2km Anomalous zone: Gold & Stibnite

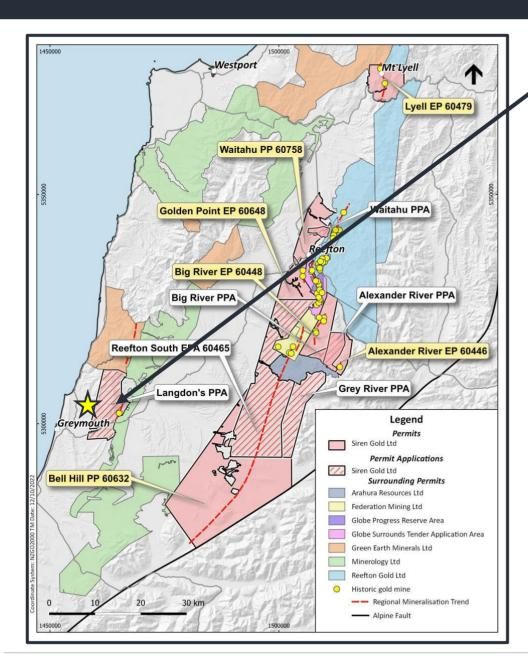






Langdons: 500m Anomalous Gold & Stibnite zone

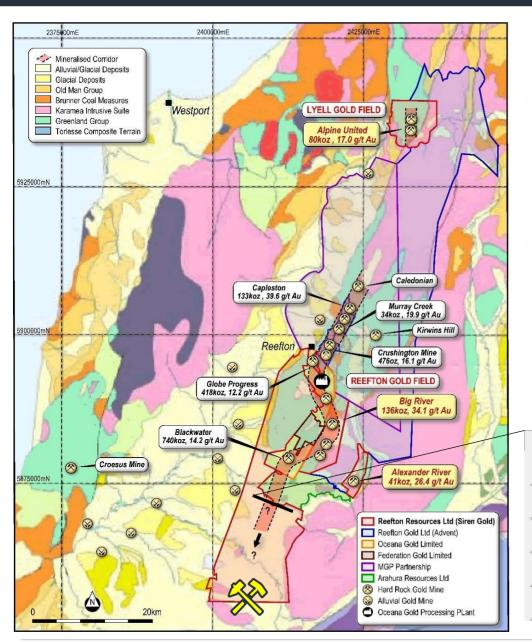




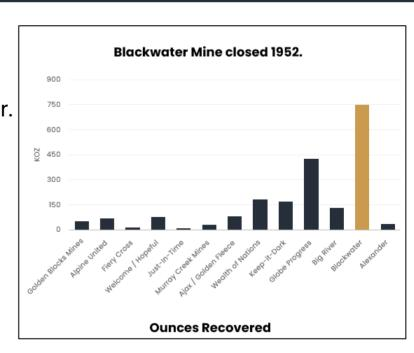
- ☆ The Langdons area contains a number of high-grade
 Au-Sb reefs
- Early reported grades were up to 2,610g/t Au and 1,120g/t Ag.
- One hole drilled 1936 at Victory Reef hit 1m @ 30g/t.
- Thin quartz veinlets with stringers of stibnite found at Langdons Reef were reported to return "no less than two ounces of gold"
- Anomalous gold, stibnite and arsenic soil geochemistry have been found over a strike length of 500m to date.


Reefton South: Significant Exploration Corridor





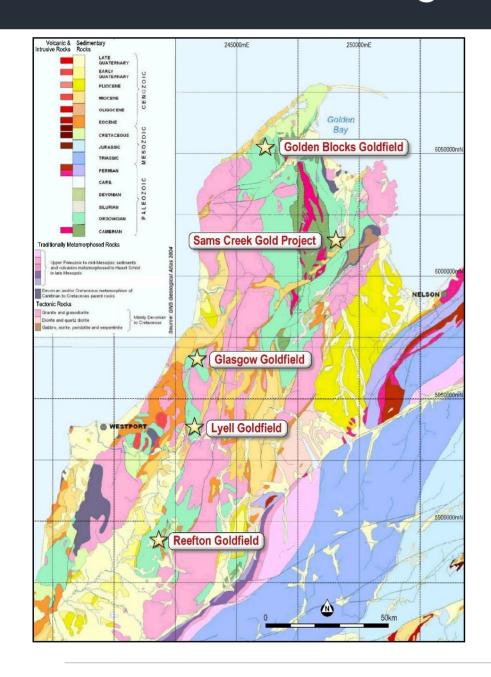
- The Reefton South Tenement is ~333sq. km and is considered to be an ~20km+ extension of the Reefton Goldfield, but undercover.
- These Greenland Group rocks lie beneath a glacial moraine cover which has masked outcrop from previous explorers.
- Huge opportunity exists for new discoveries by applying modern techniques.

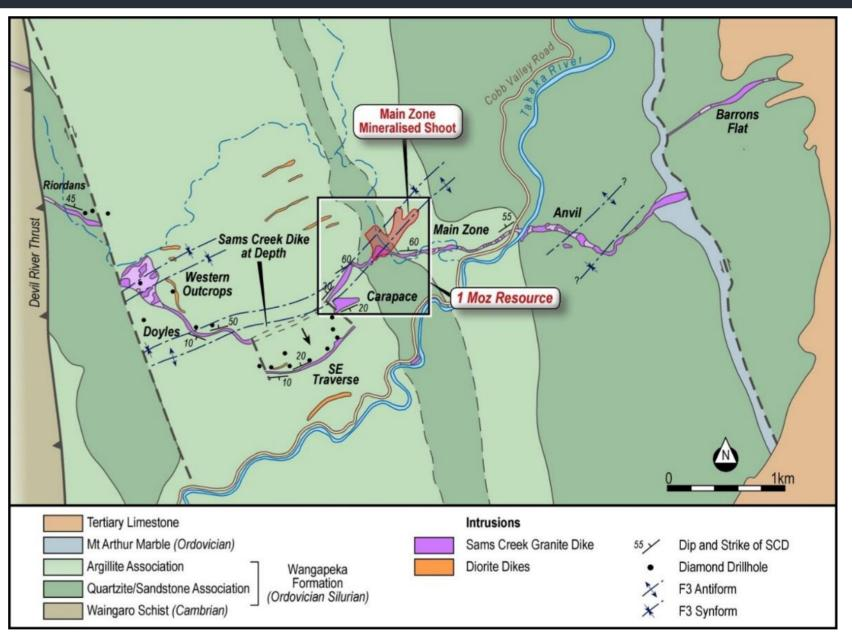




Sams Creek: 7km long mineralized dyke ~ 0.8 Million Oz





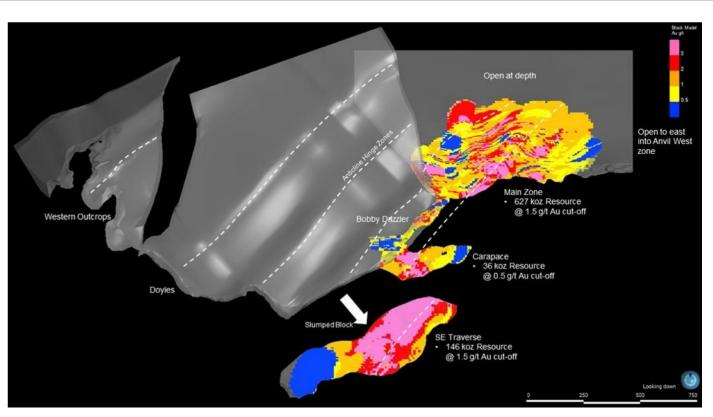


Sams Creek Mineral Resource Estimate



2022 Sams Creek Mineral Resource Estimate - 1.5g/t cut-off						
Prospect	Status	Cut-Off (g/t)	Tonnes (Mt)	Au (g/t)	Ounces (koz)	
Main Zone	Indicated	1.5	3.29	2.80	295.6	
Main Zone	Inferred	1.5	3.79	2.71	330.0	
SE Traverse	Inferred	1.5	1.17	3.56	146.1	
Carapace	Inferred	0.5	0.54	2.06	36.0	
Bobby Dazzler	Inferred	1.5	0.20	2.59	16.7	
Total	1&1		9.10	2.82	824.4	

2022 Sams Creek Mineral Resource Estimate - 1.85g/t cut-off Tonnes (Mt) Au(g/t)Cut-Off **Status Ounces Prospect** (g/t)(koz) Main 7one Indicated 1.85 2.68 3.05 262.6 266.5 Main Zone Inferred 1.85 2.68 3.10 **SE Traverse** Inferred 1.85 1.17 3.72 140.6 Inferred 0.5 0.54 2.06 36.0 Carapace 2.76 **Bobby Dazzler** 1.85 0.16 14.9 Inferred 3.10 720.6 Total 1&1 7.23

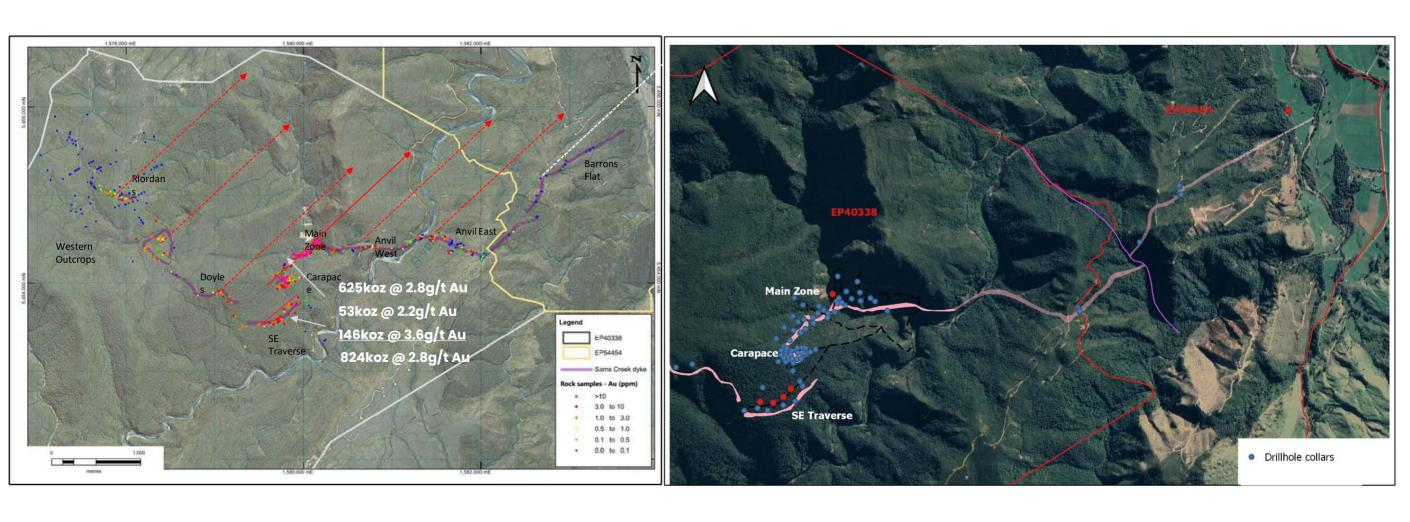


Plan view of undrilled SCD (grey) and new MRE block model (magenta high grade, blue low grade).

Sams Creek remains open in all directions with significant potential for resource growth

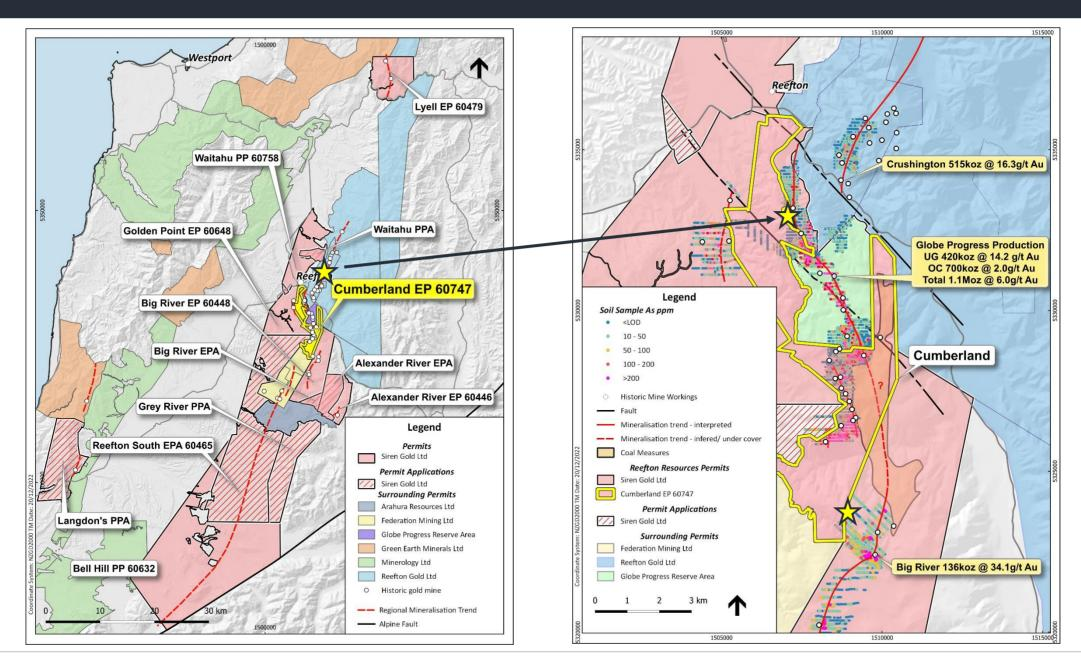
7km dyke, rock chips, drillholes, potential folds and MRE





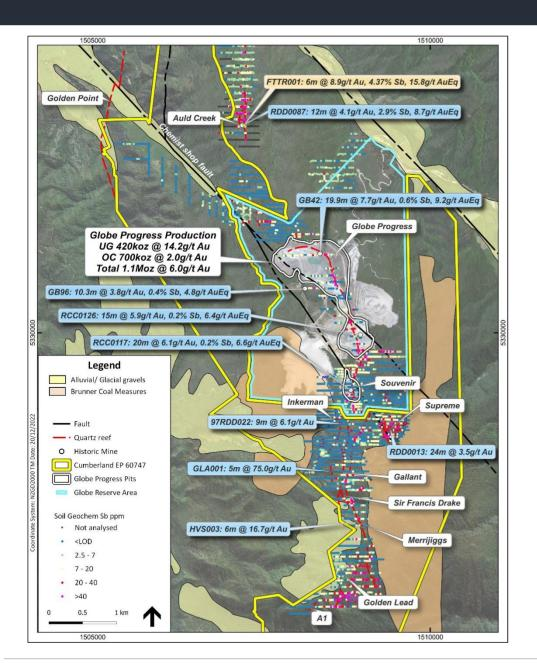
Cumberland: Siren's new granted Tenement





Cumberland: Au / Sb soil Geochem & significant drillholes



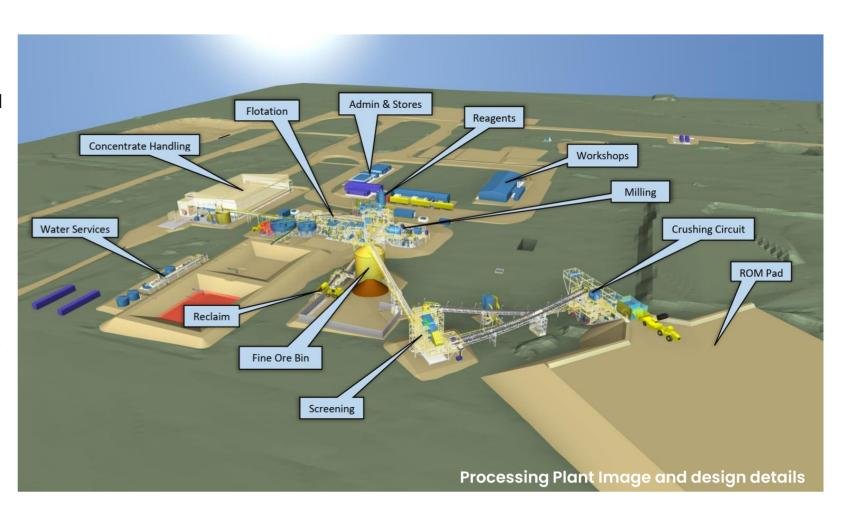


Hole ID	From	То	Interval (m)	True Width (m) ¹	Au g/t
97RDD022	107.0	116.0	9.0	9.0	6.1
97RDD029	17.0	19.0	2.0	2.0	11.8
GAL001	31.0	58.0	27.0	5.0	74.9
GAL002	34.7	37.5	2.8	2.8	6.3
GAL004	207.8	211.1	3.3	3.3	5.1
87DDMJ2	38.3	47.1	8.8	6.5	4.0
HVS003	54.0	60.0	6.0	4.2	17.6
RDD0013	37.0	47.0	10.0	10.0	3.5
	59.0	73.0	14.0	14.0	3.5
RDD0017	26.0	40.0	14.0	11.0	3.2
RDD0018	122.0	151.0	29.0	13.0	2.6
RDD0021	56.0	68.0	12.0	9.5	2.3
RDD0025	79.0	98.0	19.0	9.5	4.1

Metallurgical Testwork & Process Plant Design

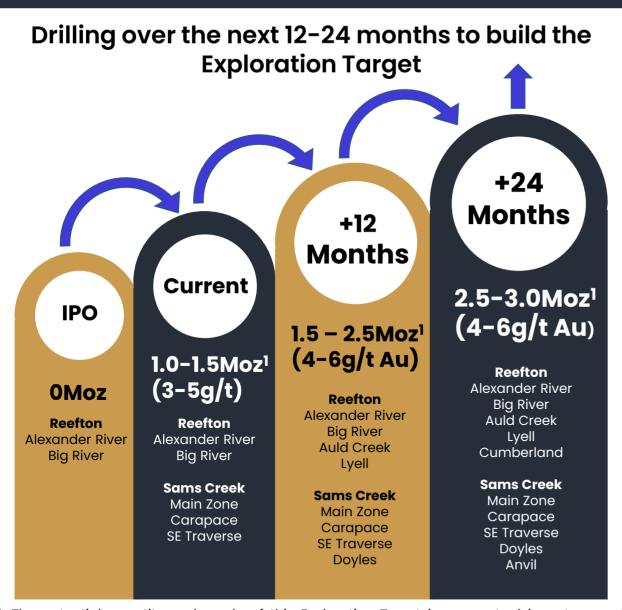


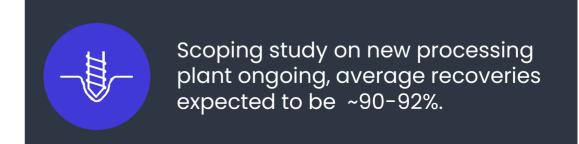
- Positive preliminary metallurgical testwork results from samples from Alexander River and Big River Projects
- Total recovery of 90% to 93% is estimated it processed with POX
- Preliminary pressure oxidation of the flotation concentrate tests followed by cyanidation gave gold extractions 92-98%
- Scoping Study reflects the test results with a conventional crush, grind, gravity and flotation flowsheet to produce a saleable concentrate
- Sams Creek testwork (2004) indicates that a recovery of 90-95% could be achieved with flotation and POX and a similar flowsheet to Reefton would be applicable
- Sams Creek recoveries achieved 89% to 96% by flotation and POX
- Ore Sorting testwork indicates Reefton and Sams Creek samples are amenable to the technology



Siren Gold Summary: 24 Months Targeting 3 Million Oz







Siren Gold Global Resource estimate 1.5g/t cut-off (100% basis)						
Project	Status	Cut-off (g/t)	Tonnes (Mt)	Au (g/t)	Ounces (koz)	
Sams Creek	Indicated	1.5	3.29	2.8	295.6	
Total	Indicated		3.29	2.8	295.6	
Sams Creek	Inferred	1.5	5.81	2.8	528.8	
Alexander River	Inferred	1.5	1.07	5.0	169.6	
Total	Inferred		6.88	3.2	694.4	
Total	Indicated & Inferred		10.17	3.0	994.0	

Note 1: The potential quantity and grade of this Exploration Target is conceptual in nature as there has been insufficient exploration to estimate a Mineral Resource and it is uncertain if further exploration will result in the estimation of a Mineral Resource.



Brian Rodan | Executive Chairman Paul Angus | Technical Director

T: + 61 (8) 6458 4200

E: admin@sirengold.com.au

W: sirengold.com.au

ASX CODE: SNG

