

Disclaimer and Forward-looking Statements



These presentation materials and the accompanying verbal presentation (together, the **Presentation Materials**) are confidential and have been prepared by Siren Gold Limited ACN 619 211 826 (**Company**). By receiving the Presentation Materials, you acknowledge and represent to the Company that you have read, understood and accepted the terms of this disclaimer. It is the responsibility of all recipients of these Presentation Materials to obtain all necessary approvals to receive these Presentation Materials and receipt of the Presentation Materials will be taken by the Company to constitute a representation and warranty that all relevant approvals have been obtained.

NOT AN OFFER

These Presentation Materials are for information purposes only.

The Presentation Materials do not comprise a prospectus, product disclosure statement or other offering document under Australian law (and will not be lodged with the Australian Securities and Investments Commission) or any other law. The Presentation Materials also do not constitute or form part of any invitation, offer for sale or subscription or any solicitation for any offer to buy or subscribe for any securities nor shall they or any part of them form the basis of or be relied upon in connection therewith or act as any inducement to enter into any contract or commitment with respect to securities. In particular, these Presentation Materials do not constitute an offer to sell or a solicitation to buy, securities in the United States of America.

NOT INVESTMENT ADVICE

The Presentation Materials are not investment or financial product advice (nor tax, accounting or legal advice) and are not investment decision. Recipients should obtain their own advice before making any investment decision.

SUMMARY INFORMATION

The Presentation Materials do not purport to be all inclusive or to contain all information about the Company or any of the assets, current or future, of the Company. The Presentation Materials contain summary information about the Company and its activities which is current as at the date of the Presentation Materials. The information in the Presentation Materials is of a general nature and does not purport to contain all the information which a prospective investor may require in evaluating a possible investment in the Company or that would be required in a prospectus or product disclosure statement or other offering document prepared in accordance with the requirements of Australian law or the laws of any other jurisdiction, including the United States of America. The Company does not undertake to provide any additional or updated information whether as a result of new information. future events or results or otherwise.

PRE-PROSPECTUS LODGEMENT ADVERTISING DISCLAIMER

The capital raising referenced in the Presentation Materials will be undertaken by the Company in connection with its proposed listing on ASX. The Company is in the process of preparing a prospectus (**Prospectus**) for the offer of fully paid ordinary shares in the capital of the Company (**Shares**) in relation to the capital raising contemplated by the Presentation Materials. A copy of the Prospectus is anticipated to be available by late August 2020 and will be available on the Company's website. All offers of Shares for the capital raising referred to in this presentation will be made in, or accompanied by, the Prospectus. Investors should consider the Prospectus in deciding whether to acquire Shares and any person who wishes to apply for Shares must complete the application form that is accompanied by the Prospectus.

FORWARD LOOKING STATEMENTS

Certain statements contained in the Presentation Materials, including information as to the future financial or operating performance of the Company and its projects, are forward looking statements. Such forward looking statements:

- a) are necessarily based upon a number of estimates and assumptions that, while considered reasonable by the Company, are inherently subject to significant technical, business, economic, competitive, political; and social uncertainties and contingencies;
- b) involve known and unknown risks and uncertainties that could cause actual events or results to differ materially from estimated or anticipated events or results reflected in such forward looking statements; and
- c) may include, among other things, statements regarding estimates and assumptions in respect of prices, costs, results and capital expenditure, and are or may be based on assumptions and estimates related to future technical, economic, market, political, social and other conditions.

The Company disclaims any intent or obligation to publicly update any forward looking statements, whether as a result of new information, future events or results or otherwise. The words "believe", "expect", "anticipate", "indicate", "contemplate", "plan", "intends", "continue", "budget", "estimate", "may", "will", "schedule" and similar expressions identify forward looking statements. All forward looking statements are qualified by the foregoing cautionary statements. Recipients are cautioned that forward looking statements are not guarantees of future performance and accordingly recipients are cautioned not to put undue reliance on forward looking statements due to the inherent uncertainty therein.

NO LIABILITY

The Company has prepared the Presentation Materials based on information available to it at the time of preparation. No representation or warranty, express or implied, is made as to the fairness, accuracy or completeness of the information, opinions and conclusions contained in the Presentation Materials. To the maximum extent permitted by law, the Company, its related bodies corporate (as that term is defined in the *Corporations Act 2001 (Commonwealth of Australia)*) and the officers, directors, employees, advisers and agents of those entities do not accept any responsibility or liability including, without limitation, any liability arising from fault or negligence on the part of any person, for any loss arising from the use of the Presentation Materials or its contents or otherwise arising in connection with it.

CONFIDENTIALITY & COMPETENT PERSONS STATEMENT

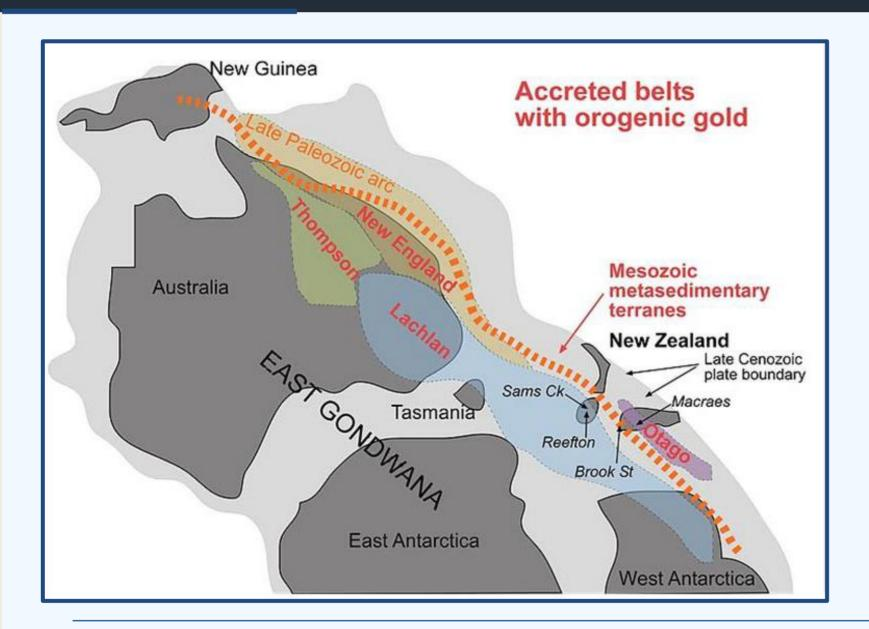
The information contained in this report relating to exploration results, exploration targets and mineral resources relates to information compiled or reviewed by Mr Paul Angus. Mr Angus is a member of the Australasian Institute of Mining and Metallurgy and is a director of and consultant to the Company. Mr Angus has sufficient experience of relevance to the styles of mineralisation and the types of deposit under consideration, and to the activities undertaken to qualify as Competent Persons as defined in the 2012 edition of the JORC "Australasian Code for Reporting of Exploration Results, Mineral Resources and Ore Reserves". Mr Angus consents to the inclusion in the Presentation Materials of the matters based on information in the form and context in which it appears.

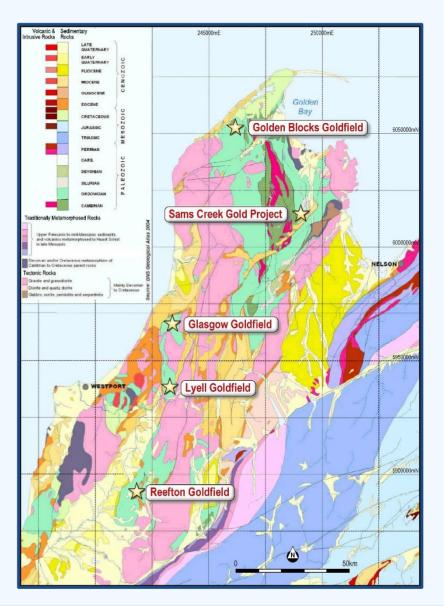
The mineral resources were first reported in announcements dated 20 July 2022 and 5 October 2022 (Announcements). The Company confirms that it is not aware of any new information or data that would materially affects the information included in the Announcement and, in the case of estimates of mineral resources, that all material assumptions and technical parameters underpinping the estimates continue to apply and have not materially changed.

Siren Gold – Exploration Presentation

Reefton Goldfield New Zealand – Originally part of the Lachlan Fold Belt







Comparison to Reefton and Victorian Goldfields

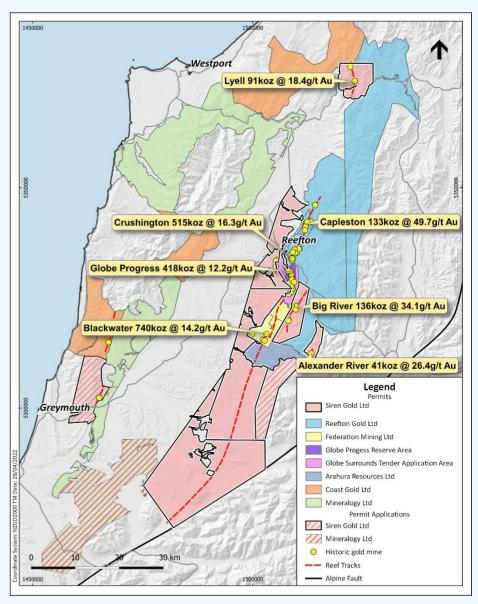


	Bendigo-Balla		
Mineralisation Controls	Bendigo-Ballarat	Fosterville	Reefton Zone
Age of Host Rocks			
Host Rock Lithology			
Deformation style during Mineralisation			
Ore Types			
Chemical Association			
Mineralised shoots			
Depth of Mineralisation			
	Mesothermal	Epizonal	Epizonal

Reefton Goldfield, New Zealand – proven high grade mining district

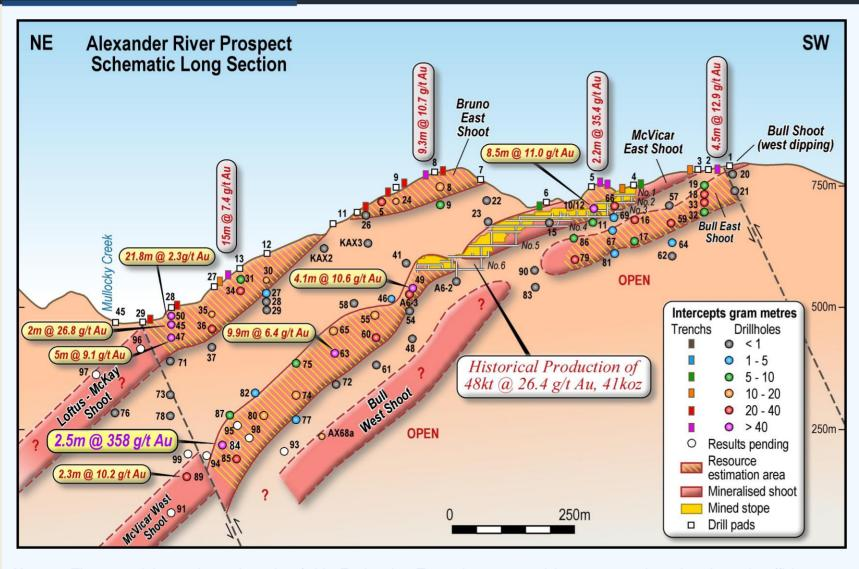


- Underexplored high grade goldfield along a 35km structural corridor
- Historical underground gold production of 2Moz @ 16g/t Au, most mining ceased after WW11
- Siren Gold has a dominant 850km² tenement package with numerous historic high-grade gold mines.
 - Neighbour Reefton Goldfields Limited backed by Eric Sprott and Oliver Lennox-King.
 - Federation Mining Limited developing twin declines at Blackwater, backed by Australian Super.
- **Increasing investment in the region**, supportive Government and community.



Maiden Resource Estimate - 131koz @ 4.1g/t Au





Note 1: The potential quantity and grade of this Exploration Target is conceptual in nature as there has been insufficient exploration to estimate a Mineral Resource and it is uncertain if further exploration will result in the estimation of a Mineral Resource.



Best drill holes:


- 2.5m @ 358g/t Au
- 8.0m @ 11.0g/t Au
- 3.0m @ 10.8g/t Au
- 2.0m @ 26.8g/t Au
- 4.1m @ 10.6g/t Au
- 5.0m @ 8.7g/t Au
- 2.1m @ 19.3g/t Au

AXDDH084 - McVicar West shoot 2.5m @ 358g/t Au



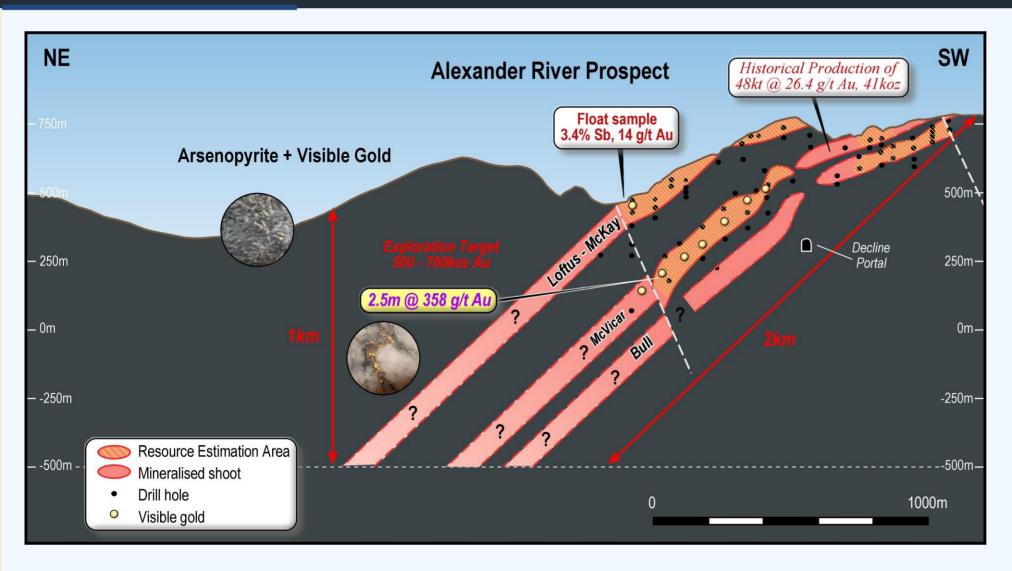






Exploration Target – 500 to 700koz @ 5-7g/t Au





- Exploration Target of 500-700koz @ 5-7g/t Au¹ - to 200mRL (~500m vertical)
- At 2kms down plunge is only 1km vertically
- Access via a decline from 300mRL.
 - Mineralisation 500m above and 800m below the portal.
- Acicular arsenopyrite dominates, visible gold appears to be increasing with depth.

8

Note 1: The potential quantity and grade of this Exploration Target is conceptual in nature as there has been insufficient exploration to estimate a Mineral Resource and it is uncertain if further exploration will result in the estimation of a Mineral Resource.

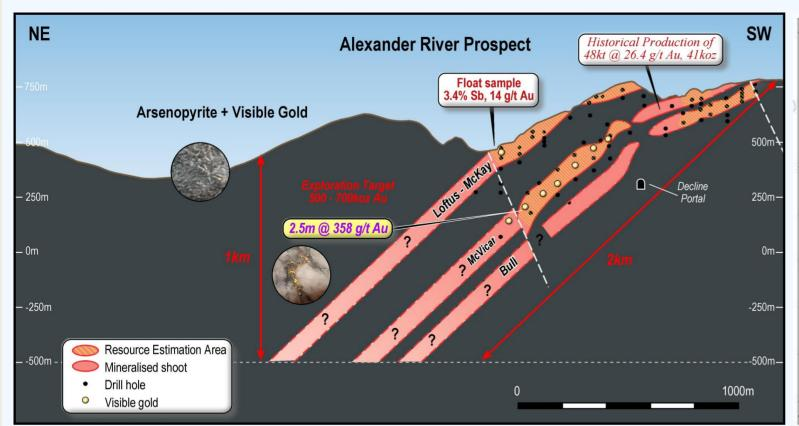
Siren Gold – Exploration Presentation

Alexander River – Compared to Blackwater



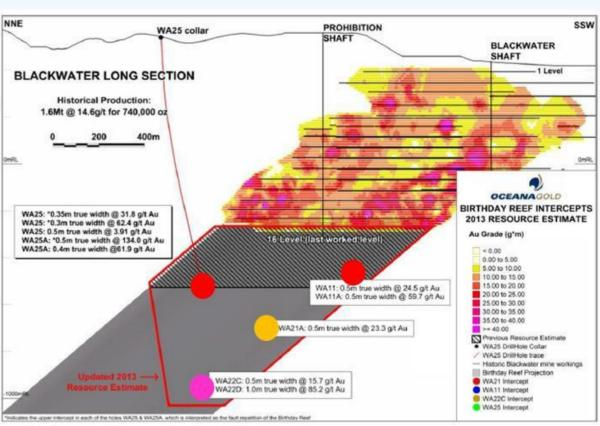
Alexander River

Exploration Target - 500-700koz @ 5-7 g/t Au



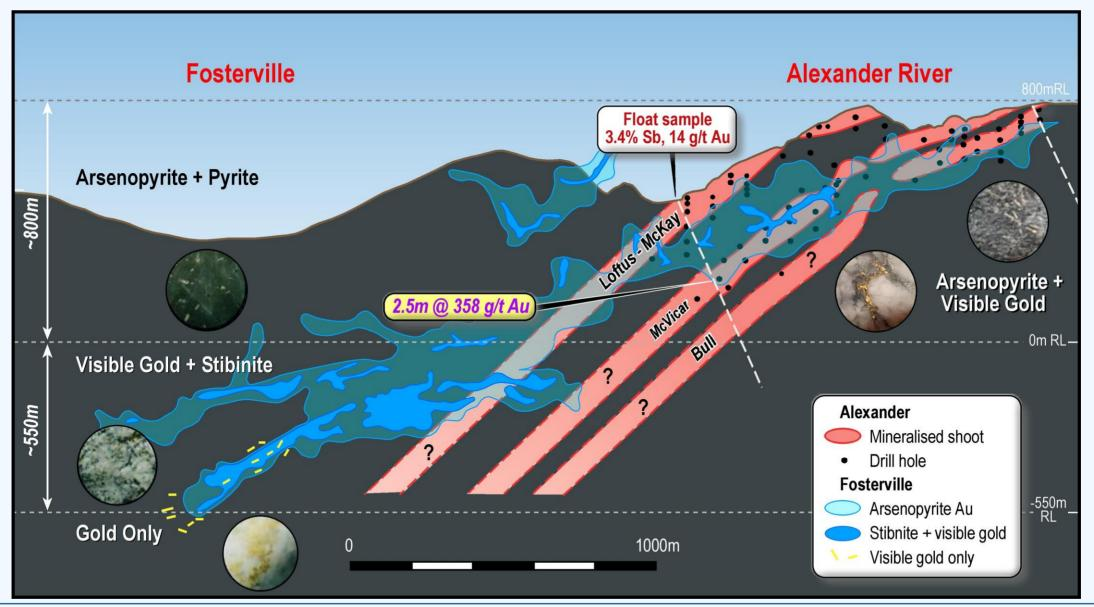
Blackwater (Federation Mining)

Blackwater produced 740koz @ 14.2g/t Au with plans to produce an additional 700koz. (total -1.4Moz Au)



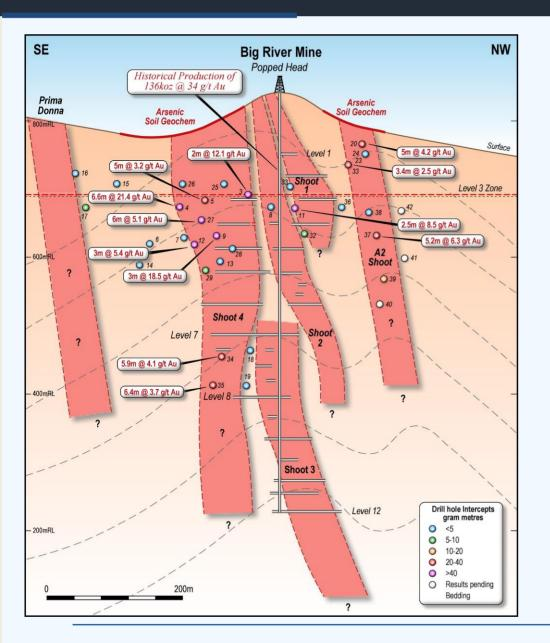
Alexander River compared to Fosterville





Big River – Historical production 34.1g/t Au, 136koz





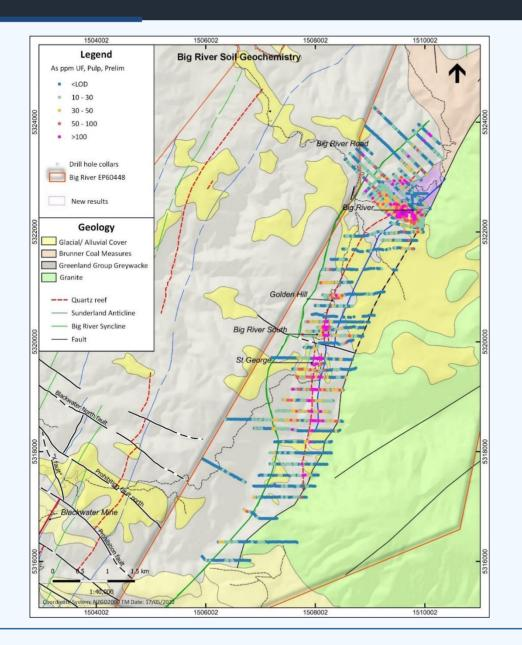
- Historic Production 136koz @ 34.1g/t Au.
- Mined to 560m, 12 levels, closed in 1942 due to WWII
- Contains massive Stibnite veins high grade gold
- Best drill holes:
 - 6m @ 21.4g/t Au Shoot 4
 - > 3m @ 18.5g/t Au Shoot 4
 - > 2m @ 12.1g/t Au Shoot 4
 - > 6m @ 5.1g/t Au Shoot 4
 - > 5m @ 4.2g/t Au Shoot 4
 - 5m @ 6.3g/t Au A2 Shoot

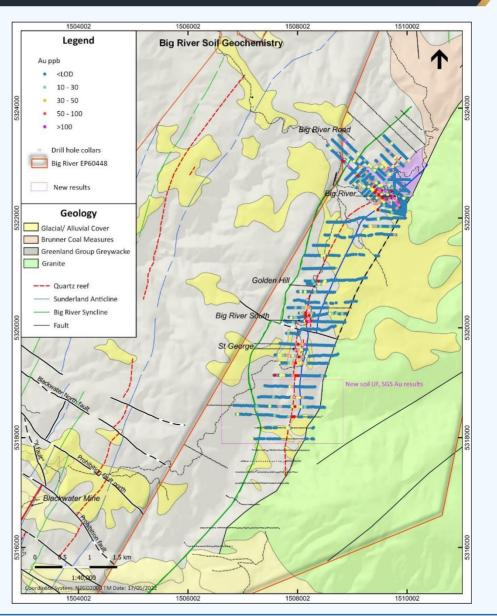


Exploration Target of 100-125koz @ 7-9g/t Au¹. Shoot 4 only

St George – 4km+ Mineralised Zone

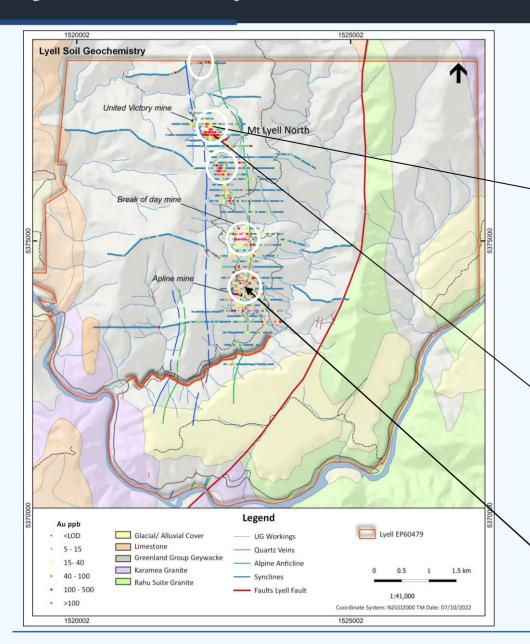






Lyell – Mt Lyell 5km Mineralised zone





Trench LYTR_001 - awaiting gold assays

	From	То	Geological Description	As ppm
	0	1	greywacke	90
	1	2	greywacke	150
	2	3	Sandstone minor acicular aspy and 5-30mm white/grey quartz veins.	1,750
	3	4	Sandstone abundant acicular aspy, 2-10mm translucent quartz veinlets.	6,250
\dashv	4	5	Siltstone, abundant acicular aspy.	5,000
	5	6	Siltstone, white/grey <10mm quartz veins, abundant fine acicular aspy.	9,000
	6	7	Siltstone, mod amount of fine acicular aspy and occasional <50mm white/grey quartz ve	280
	7	8	Siltstone, weakly silicified with abundant acicular aspy.	9,000
	8	9	Siltstone, trace aspy	200
	9	10	greywacke	95

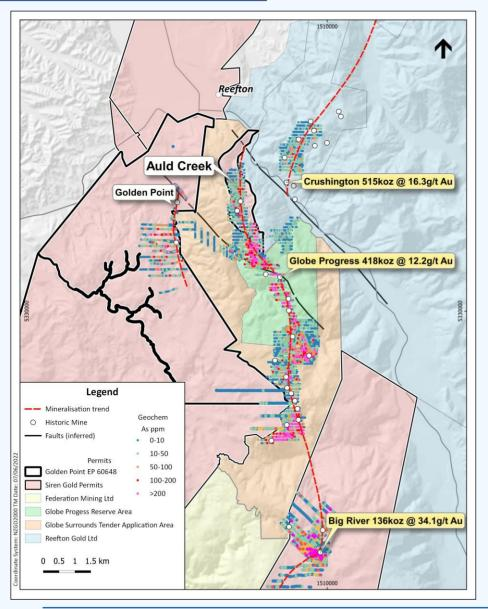
Trench LYTR_002 - awaiting gold assays

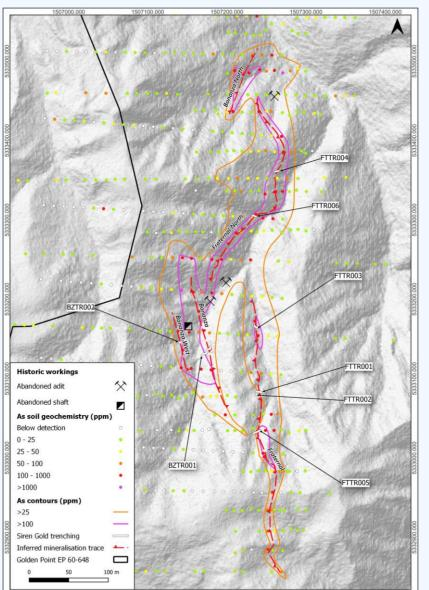
From	То	Geological Description	As ppm
0	0.8	greywacke	80
8.0	2	Sandstone minor acicular aspy.	300
2	3	Sandstone abundant acicular aspy, 2-10mm translucent quartz veinlets.	9,000
3	4	Sandstone abundant acicular aspy	1,000
4	5	Siltstone, abundant acicular aspy.	8,000
5	6	greywacke	160
7	8	greywacke	75

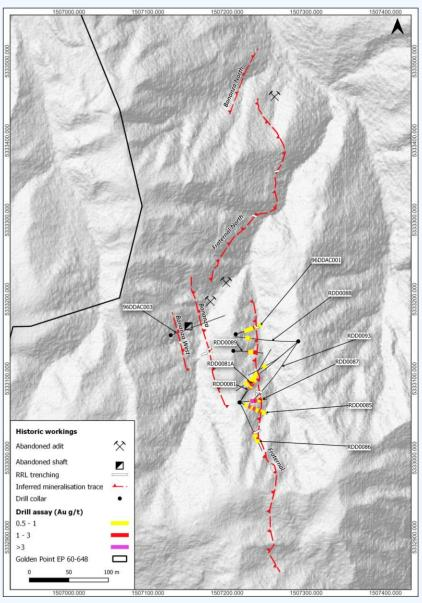
Alpine United Mine produced 80koz @ 17g/t Au

Auld Creek - 2km Mineralised Zone










Auld Creek – Trench FTTR001 (6m @ 15.8 g/t AuEq)






Gold equivalent formula ($AuEq = Au g/t + 1.58 \times Sb \%$) used by Mandalay Resources Ltd for the Costerfield mine (*refer Mandalay Technical Report, 2022 dated 25 March 2022*). The formula is based on a gold price of US\$1,700 per ounce, antimony price of US\$8,500 per tonne and metal recoveries of 93% for gold and 95% for antimony.

Auld Creek – RDD087 (True width 12m @ 8.1g/t AuEq)



RDD087					
From	То	Interval (m)	Au ppm (OGL)	Sb (%) pXRF	AuEv g/t
63	64	1	2.60	16.45	28.59
64	65	1	6.96	23.99	44.86
65	66	1	6.89	2.91	11.49
66	67	1	5.56	2.97	10.25
67	68	1	9.19	16.84	35.80
68	69	1	6.96	0.43	7.64
69	70	1	8.91	6.2	18.71
70	71	1	5.31	1.11	7.06
71	72	1	1.97	2.6	6.08
72	73	1	5.09	0.11	5.26
73	74	1	10.10	0.1	10.26
74	75	1	5.85	0.31	6.34
75	76	1	5.88	0.02	5.91
76	77	1	4.55	0.03	4.60
77	78	1	4.69	3.74	10.60
78	79	1	4.24	7.49	16.07
79	80	1	4.83	0.76	6.03
80	81	1	3.87	0.03	3.92
81	82	1	1.22	0.01	1.24
82	83	1	2.41	0.73	3.56
83	84	1	3.63	3.65	9.40
84	85	1	1.16	0.14	1.38
85	86	1	2.91	0.01	2.93
86	87	1	2.20	4.01	8.54
87	88	1	2.04	2.84	6.53
88	89	1	2.91	0.01	2.93
89	90	1	1.29	0.01	1.31
90	91	1	0.40	0.01	0.42
91	92	1	1.24	2.05	4.48
92	93	1	7.12	0.89	8.53
93	94	1	5.96	0.26	6.37
94	95	1	2.48	0.05	2.56
95	96	1	1.20	0.01	1.22
96	97	1	0.95	0.01	0.97
97	98	1	1.37	0.04	1.43
98	99	1	0.17	0.01	0.19
	35		4.11	2.88	8.66

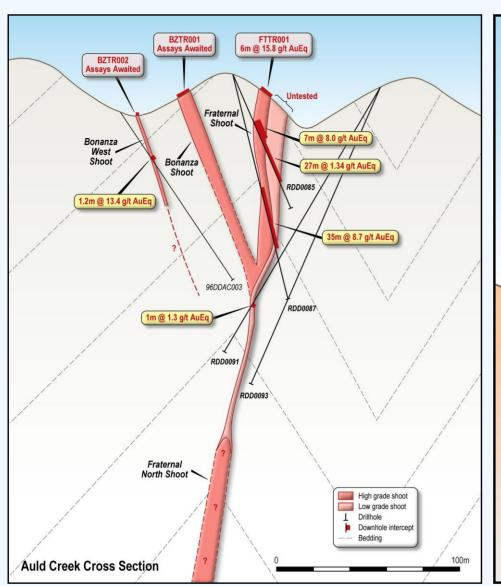


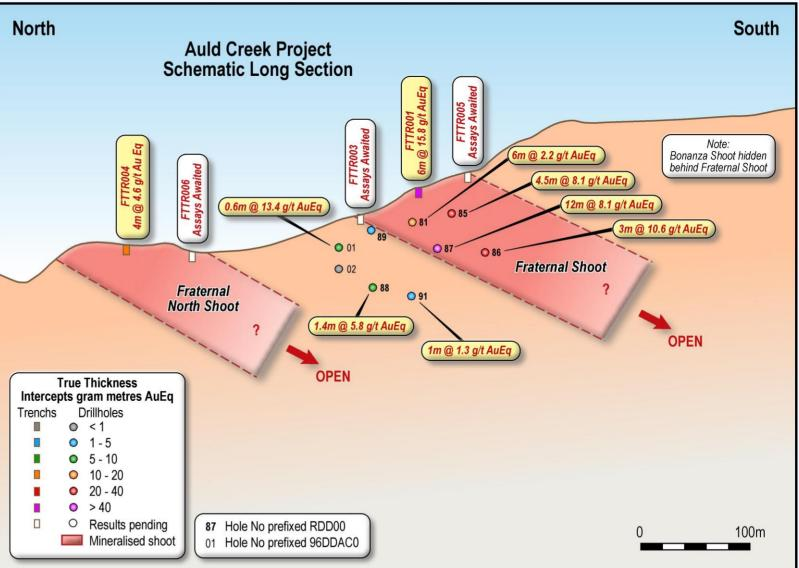
Trench FTTR001

From	То	Geological Description	Au g/t	Sb %	AuEq g/t
0	1	Silicified sandstone with rare arsenopyrite (AP). No visible stibnite (Sb).	0.2	0.1	0.3
1	2	Silicified sandstone, full of disseminated AP, very small Sb crystals.	0.4	0.35	0.5
2	3	Silicified sandstone with disseminated AP and a 5-10cm thick massive Sb vein. Sb vein runs parallel to outcrop orientation into the next sample.	8.2	1.0	9.8
3	4	Silicified sandstone with abundant AP and 5-10cm Sb vein. Gossanous textures adjacent to 10-20mm thick quartz veins.	3.4	18.9	33.2
4	5	Silicified sandstone with ~5% disseminated acicular AP.	11.1	1.1	12.9
5	6	Silicified sandstone with ~5% disseminated acicular AP.	4.1	0.2	4.4
6	7	Silicified sandstone with ~5% disseminated acicular AP	8.7	0.5	9.5
7	8	Silicified sandstone with ~5% disseminated acicular AP and a 10-20cm Sb vein.	17.9	4.5	25.0
		Weighted Average	8.9	4.4	15.8

Auld Creek – 2km Mineralised Zone

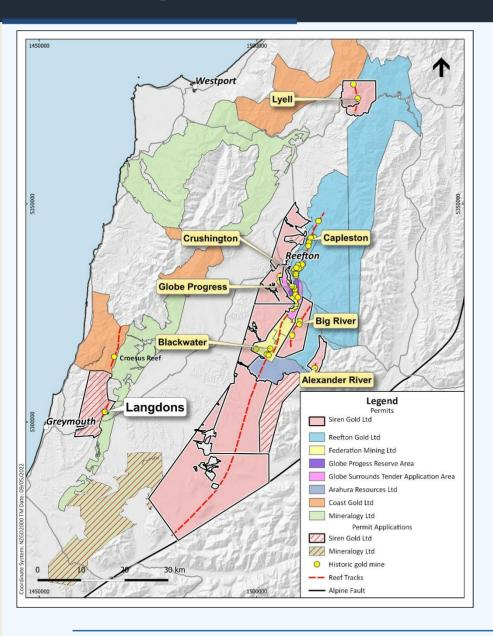






Langdons – New permit application

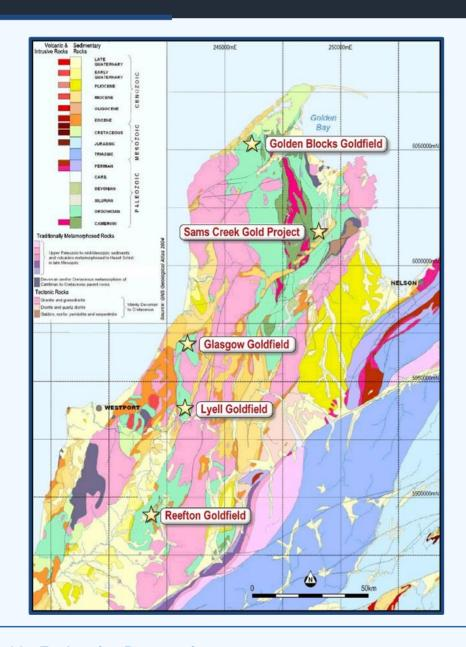


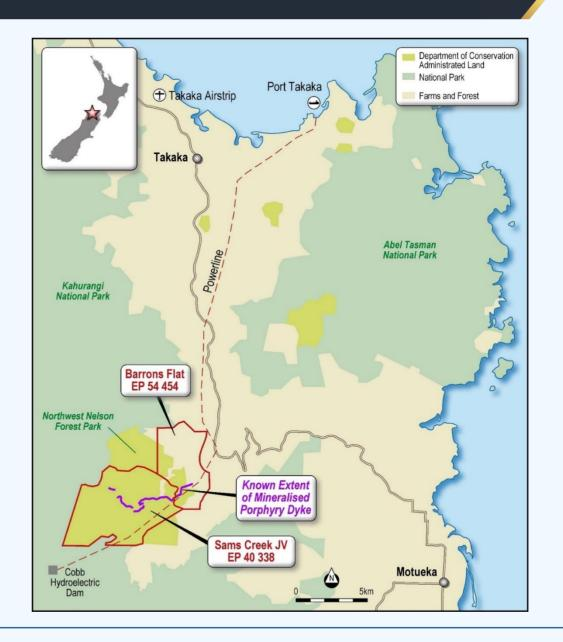


- The Langdons area contains a number of high-grade Au-Sb reefs ranging from 0.6 to 2.7m wide that were mined with a recovered grade of 60g/t Au. Early reported grades were up to 2,610g/t Au and 1,120g/t Ag.
- An outcrop of the Langdons Lode was sampled by Morgan in 1911 (8.8g/t Au and 14.1% Sb for 31g/t AuEq) and Dominion Laboratories in 1933. (89.9g/t Au and 64.1% Sb for 191g/t AuEq).
- Only one hole has been drilled in the area to date (in 1936) and it intersected the Victory Reef (1m @ 30g/t).
- Thin quartz veinlets with stringers of stibnite were also found at Langdons Reef and were reported to return "no less than two ounces of gold". Gold and arsenopyrite were also found in the wall rock, suggesting a similar As-Au relationship to that observed at Siren's Alexander River Project.
- Anomalous gold, stibnite and arsenic soil geochemistry have been found over a strike length of 500m to date.

Sams Creek Tenements

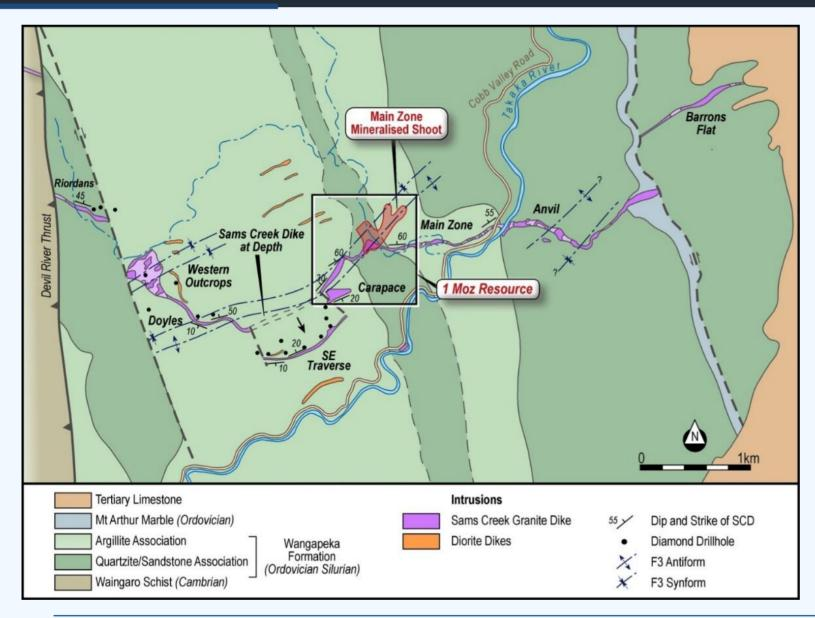


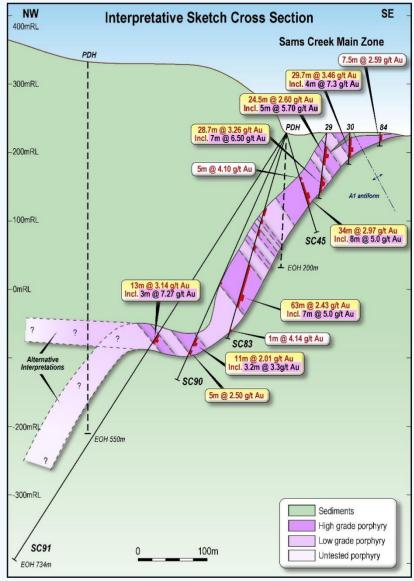




Sams Creek, New Zealand – 7km long mineralised dyke

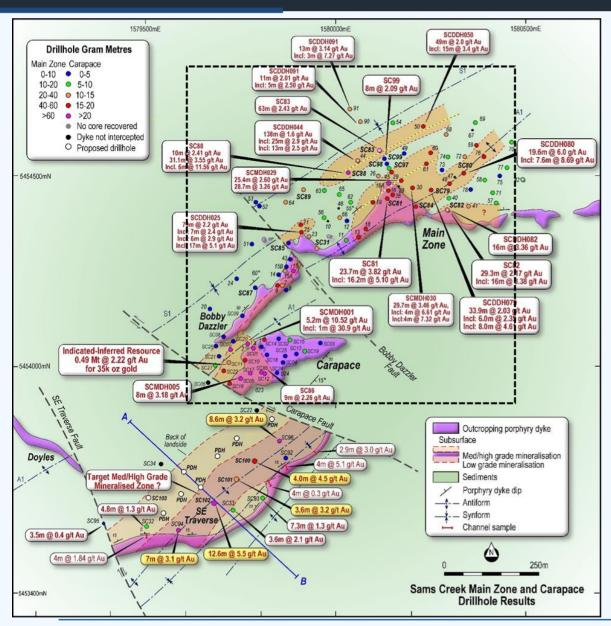






Sams Creek- SE Traverse to Main Zone





Main Zone & Carapace

Table 1. 2013 Resource estimate at a 1.5g/t cut-off.	

	2013 Sams Creek Mineral Resource Estimate					
Category	Jonnes (Mt)	Grade (g/t Au)	Contained Gold (koz)			
Indicated	5.0	2.48	402			
Inferred	2.5	2.33	187			
Total	7.5	2.43	588			

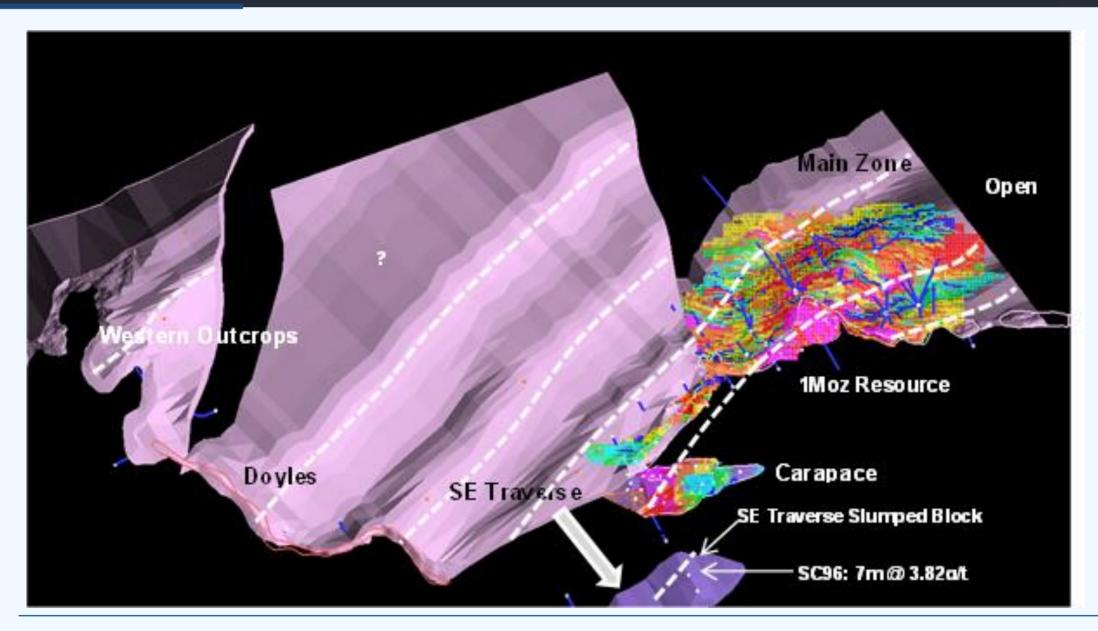
SE Traverse

Table 2. SE Traverse significant drill hole intersections.

Table 2. 02 Have been significant and the first sections.				
Hole ID	From (m)	To (m)	Interval (m)	Gold (g/t)
SCDDH094	7.7	14.7	7.0	3.1
SCDDH096	39.8	48.8	8.6	3.2
SCDDH100	53.5	57.5	4.0	4.5
SCDDH101	43.9	47.5	3.6	3.2
SCDDH102	13.4	26.0	12.6	5.5

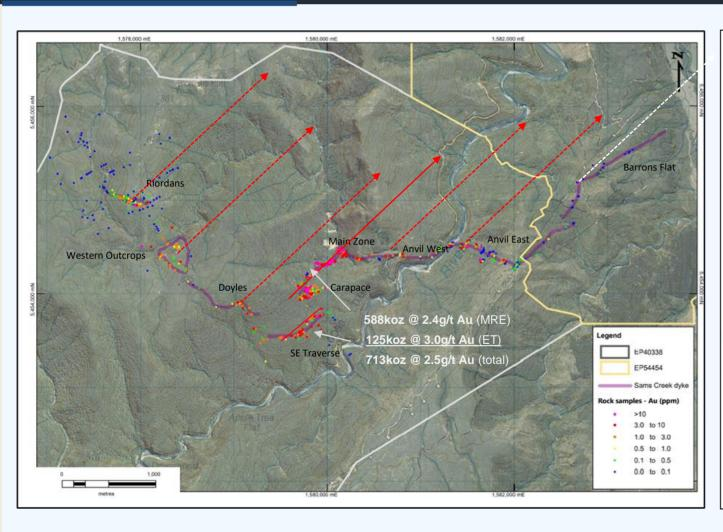
Sams Creek - Wireframe and Resource block model

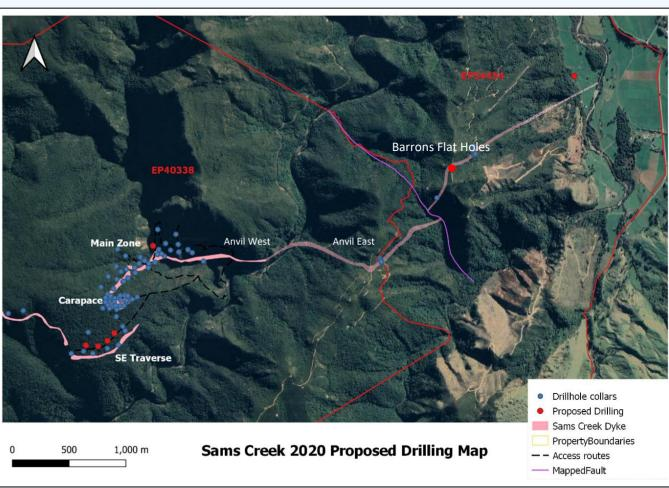




Sams Creek, 7km long dyke rock chips & drillholes





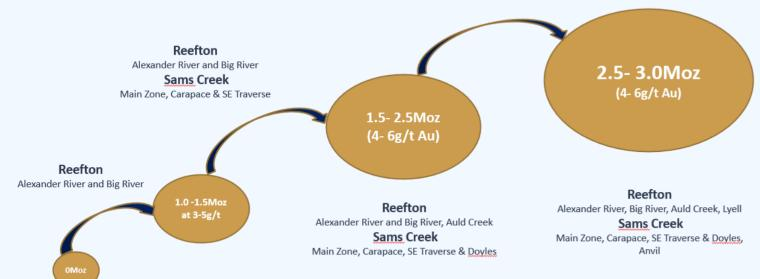


Siren Gold Summary - Next Steps



Siren's Mineral Resource Estimate					
Project Tonnes (kt) Grade (g/t) Ounces (koz)					
Alexander River					
Inferred	1,000	4.1	131		
Sams Creek					
Indicated	4,095	2.5	328*		
Inferred	2,047	2.3	153*		
Total Sams Creek	6,142	2.4	482*		
Siren's Total Indicated and Inferred	7,142	2.6	613		

^{*}Depleted to reflect Siren's (81.9%) interest.



12 months

- ➤ Drilling over the next 12-24 months will focus on:
 - Alexander River
 - ➤ Big River
 - > Auld Creek
 - > Lyell
 - Doyles (Sams Creek)
- ➤ Met-testwork on Alexander, Big River and Sams Creek indicates that a gold recovery of approximately 90-92% could be achieved.
- > Scoping study on a flow sheet centralised processing plant well advanced.
- > investigating the use of advanced ore sorting beneficiation technologies to upgrade the Reefton and Sams Creek ores prior to trucking

24 months

Current

IPO

Exploration Targets - Pathway to multi-million ounces



Project	Current	Exploration Target			
Project	Current	Au (g/t)	Koz	Notes	
	Main Zone	2.4	588	1	
Sams creek	SE Traverse	3.0	125	2	
	Total	2.5	713		
	Alexander	5.5	500	3	
Reefton	Big River	7.0	100	4	
	Total	5.8	600		
Total		4.0	1313		
		Explo	oration Target		
Project	12 Months	Au (g/t)	Koz	Notes	
	Main Zone	3.0	500	5	
C	SE Traverse	3.0	100	2	
Sams creek	Doyles	3.0	200	6	
	Total	3.0	800		
	Alexander	5.5	700	7	
Reefton	Big River	6.0	400	8	
	Total	5.7	1100		
Total		4.6	1900		
			<u> </u>		
Project	24 months	Exploration Target			
	ļ <u>-</u>	Au (g/t)	Koz	Notes	
	Main Zone	3.0	600	9	
Sams creek	SE Traverse	3.0	100	2	
	Based	3.0	400	10	
	Total	3.0	1100		
Reefton	Alexander	6.0	900	11	
	Big River	6.0	500	12	
	Lyell	5.0	200	13	
	Total	5.9	1600		
Total		4.7	2700		

	Notes
1	Existing JORC resource completed by Golder 2013 - see Siren press release 3 June 2022.
2	Based on existing drill holes average that average 7m @ 4.1g/t over 600m strike and 100m dip (see Siren press reelase 3 June 2022). At a density of 2.6m3 = 1.1Mt @ 4.1g/t = 145koz, Rounded down to 3g/t and 125koz.
3	Exploration Target 500-700koz @ 5-7g/t Au announced in Siren press release 19 August 2021. 500koz @ 5.5g/t used.
4	Exploration Target 100-125koz @ 7-9g/t Au bannounced in Siren press release 23 September 2021. 100koz @ 7g/t used.
5	Based on new Main Zone model with tighter search to increase grade but reduced ounces.
6	Based on drilling an interpreted fold hinge at Doyles based on surface mapping and elevated rock chip samples, and drilling im the Main Zone- see press Siren release dated 3 June 2022. Exploration Target based on 1km long fold hinge down to the Main Zone with similar grade to SE Traverse fold hinge (see note 2). Based on a 1km strike @ 4.1g/t = 240koz. Rounded down to 3g/t and 200koz.
7	Exploration Target 500 -700koz @ 5-7g/t Au announced in Siren press release 19 August 2021. 700koz @ 5.5g/t used with additional deeper drilling.
8	Exploration Target based on all 6 shoots drilled down to 500m below surface see press release dated 23 September 2021.
9	Main Zone extend down plunge with ET increased from 500 (Note 5) to 600koz
10	Based on drilling a second interpreted fold hinge at Doyles, see press Siren release dated 3 June 2022. Exploration Target based on 1km long fold hinge with similar grade to SE Traverse fold hinge (see Note 2). Based on a 1km strike @ 4.1g/t = 240koz. Rounded down to 3g/t and 200koz. for a total of 400koz.
11	Based on extending the Alexander shoots a further 200m down plunge to to -700mRL. This is a similar depth to the Blackwater shoot drilled to date see press release dated 03 May 2022.
12	Big River shoots extended to 700m below surface.
13	Lyell Explortaion Target is based on its similarities with Alexander River ie 3km long Au and As soil anomally with disseminated acicular arsenopyrite mineralisation and rock chip samples up to 9g/t Au see press release dated 28 April 2022. The Alpine United mine with historic production of 80koz @ 16g/t was located on the soil anamallly.



Paul Angus | Technical Director

T: + 61 (8) 6458 4200

E: pangus@sirengold.com.au

W: sirengold.com.au

ASX CODE: SNG

